DEUEL CO PRODUCTION / REAS STATE GAME <u>Legend</u> Wigdale Residence Status Not Participating Participating <u>Turbine Location</u> GE 2.3-116 STATE GAME PRODUCTION AREA **GE 2.82-127** ---- Access Road ---- Gen-Tie NATIONAL WATERFOR O&M Building Project Substation STATE GAME PRODUCTION AREA Collection Line Road Classification US/State Route DEWORAK STATE WILL MANAGEMENT County Road ---- Dirt/Unpaved Road Project Switchyard Project Boundary Township Boundary Constraints Area **Landowner Parcel Status** Participating - Wind Agreement STATE GAME ICTION® AREA STATE GAME STATE GAME PRODUCTION AREA



EXHIBIT A






Old Turbine Site Survey Corridor

New Turbine Site

→ Shift Direction

Constraints Area

Wetlands







Old Turbine Site Survey Corridor

New Turbine Site


→ Shift Direction

Constraints Area

Wetlands









Old Turbine Site Survey Corridor

New Turbine Site

→ Shift Direction

Constraints Area

Wetlands





March 16, 2020







Old Turbine Site Survey Corridor


New Turbine Site

→ Shift Direction

Constraints Area

Wetlands







Old Turbine Site Survey Corridor


New Turbine Site

→ Shift Direction

Constraints Area

Wetlands







Old Turbine Site Survey Corridor

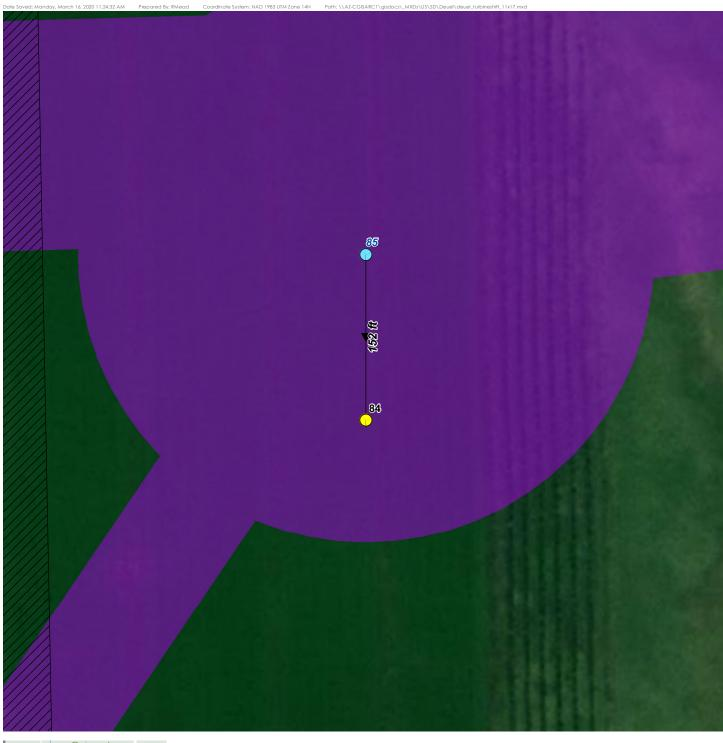
New Turbine Site

→ Shift Direction

Constraints Area

Wetlands







Old Turbine Site Survey Corridor

New Turbine Site

→ Shift Direction

Constraints Area

Wetlands

