May 5, 2016



Wilson Service Hill City South Dakota




Table of Contents

- Description of Service
- Area Map w/Cable Route
- Trouble Ticket Details 2013, 2014, 2015 & 2016
- Electrical Influences
- 2014 Lightning Remediation



Customer Service Description

Circuit Number: 6055742069

Product Family: RES PRIMARY

CLLI Code: HLCYSDCO

Customer Address: 11061 CASTLE CREEK RD

MAPQUEST HILL CITY, SD 57745-6021

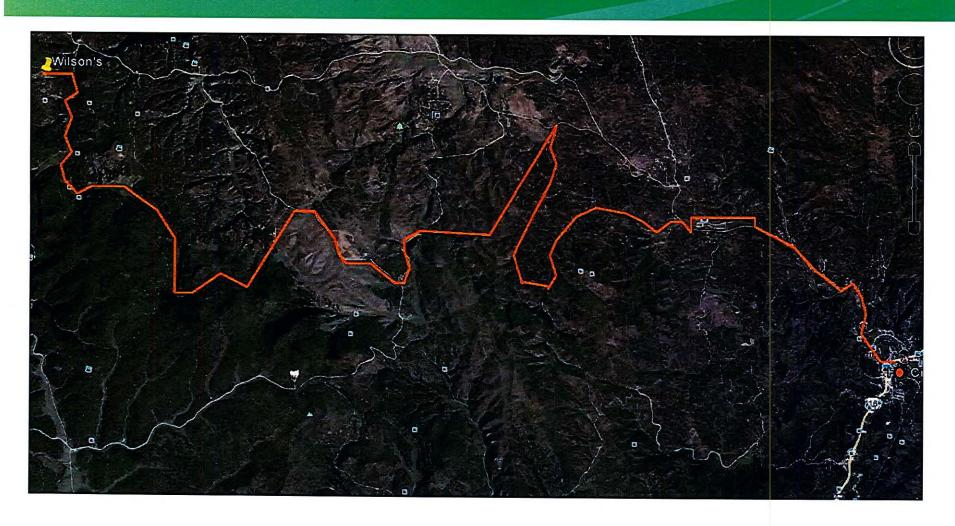
GIS Cordinates: 44.006953 -103.845891

Billing Name: JON & BARBARA WILSON

- The Wilson's are served by the last digital carrier system on this route which is 111,626 feet or 21.14 miles from the Hill City Central Office located at 205 Walnut St.
- There are four carrier systems on this cable route serving 241 customers today



Cable Route / Map





8 Trouble Tickets Total

- 2 Power Outages
- 2 Electronics
- 3 No Trouble Found

1 Long Distance Outage (Statewide)

Repair Reported	Commit Date	Repaired Date	Description
Friday 10/5/2013 8:55AM	10/9/2013	10-9-13 12:34PM	STORM CAUSD PG2 TO GO DOWN - (HISTORIC BLIZZARD / POWER)
Saturday 9-6-13 1:45P	9/6/2013	9-6-13 2:12PM	TALKED TO SUB PHONE NOW WORKNG
Tuesday 7/16/2013 9:53A	7/16/20137/16/2013		NO DISPATCH- LONG DISTANCE OUTAGE STATEWIDE
Saturday 7-13-13 7:25P	7/15/2013	7-15-13 2:15PM	FOUND OK SUSPECT PLANT - No Trouble Found
Wednesday 5-29-13 1:20P	5/30/2013	5-30-13 12:55PM	DEF HOUSING (Power)
Wednesday 4-24-13 7:52A	4/24/2013	4-24-13 11:30AM	EF PG MOUNTING GO DIG (BAD CARD)
Monday 4-22-13 12:49A	4/23/2013	4/23/2014	DIGITAL CHANNEL CARD (BAD CARD)
Thursday 4-11-13 5:11P	4/11/2013	4-11-13 5:12PM	no dispatch, no repair ticket authorized



6 Trouble Tickets

- 3 No Trouble Found
- 1 Cable Issue
- 1 Lightning
- 1 Power

Repair Reported	Commit Date	Repaired Date	Description	
Wednesday 9/24/2014	9/25/2014	9-25-14 - 3:30PM	TA DIE RESTORED - No Trouble Found	d
Saturday 8-30-14 9:21AM	9/4/2014	9-4-14 - 10:00AM	cable cut	
Saturday 6-28-14 6:54PM	7/1/2014	7-1-14 - 1:30PM	REPLACE CO CARD AND FUSES AT RT	(BAD CARD)
Thursday 6-26-14 9:42PM	6/27/2014	6-27-14 - 1:57PM	GDS NTF. UP AFTER STORM NTF-NO	TROUBLE FOUND
Tuesday 6-24-14 9:54AM			CANCELLED BY CUSTOMER	
Sunday 6/15/2014 11:30AM	6/16/2014	6-16-14 - 1:30PM	POWER CYCLE REPEATER HOUSING	(Power)



5 Trouble Tickets

- 2 Go Digital Cards
- · 3 No Problems Found


Repair Reported	Commit Date	Repaired Date	Description
Tuesday 10-27-15 11:09AM	10/28/2015	10-28-15 5:22PN	NTF - Storm caused Power Outage - Suspected Battery Failure - Tested Batteries - GOOD
Tuesday 08-18-15 7:49AM	8/18/2015	08-18-15 8:08PM	No Trouble Found - Suspect Plant / Cable
Sunday 08-08-15 10:39AM	8/11/2015	08-11-15 6:44PM	REPLACED DIGITAL CHANNEL CARD
			No Trouble Found - Good to SNI - Subscriber Network
Tuesday 07-21-15 1:43PM	7/22/2015	07-24-15 3:10PM	Interface
Sunday 05-10-15 7:26PM	5/13/2015	05-13-15 2:42PM	REPLACED DIGITAL CHANNEL CARD



NONE



Lightning Remediation 2014



Grounding Remediation

The grounding remediation completed for the Ferebee's also encompassed the Wilson's

- Technician Hours 104.5
- Technician Expense = \$8,882.50

Grounding Remediation - 40ft trench, 40 inches deep, 18 inches wide, with 8 inches
of Low Ohm Concrete in the bottom of the trench and a #2 solid copper tinned wire
placed in the center of the low ohm concrete mix

Total Spent on Ground Remediation & Wilson's Trouble Tickets -					
Date	CMS#	2013, 2014 & 2015 - \$28,538.86 Description		Invoice	
12/9/2014		George Ferebee's Terminal – Grounding	\$	Invoice 2,101.00	
12/9/2014		Castle Creek Road – Grounding	\$	2,209.17	
12/9/2014		East Slate Road – Grounding	\$	2,149.98	
12/9/2014		Williams Draw – Grounding	\$	2,028.55	
12/9/2014		12180 Deerfield Road (Wilsons) – Grounding	\$	2,120.39	
12/9/2014		Ground Enhancing Material	\$	4,415.27	
6/26/2015	15136679	Gillette Prairie Forestry Road (Ped Washed in Creek)	\$	232.00	
Noise/Powe	r Mitigation S	pecialist @\$550.00/day 8 days	\$	4,400.00	
40		Tech Time Not Included	\$	19,656.36	
10			Ce	ntury Lin k	