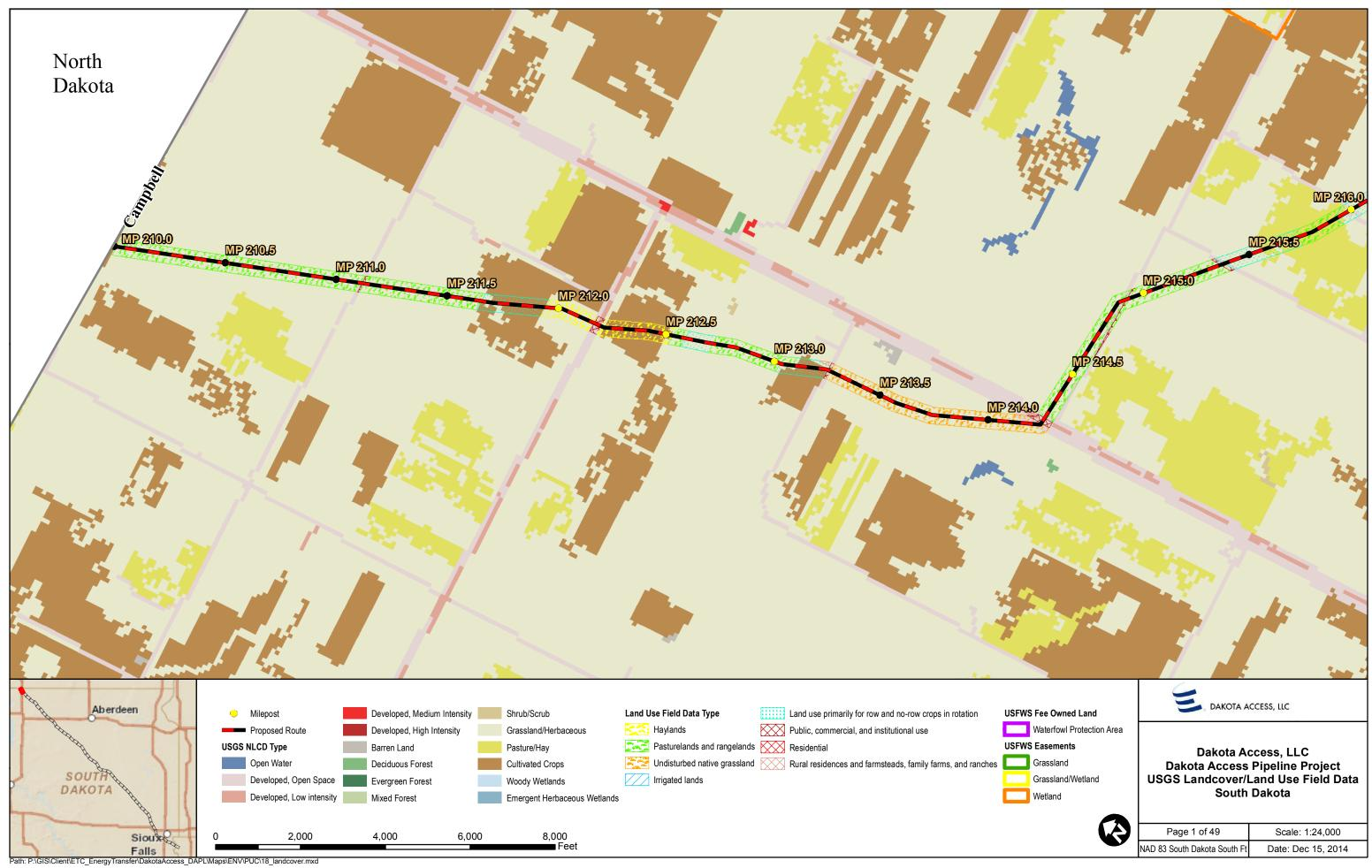


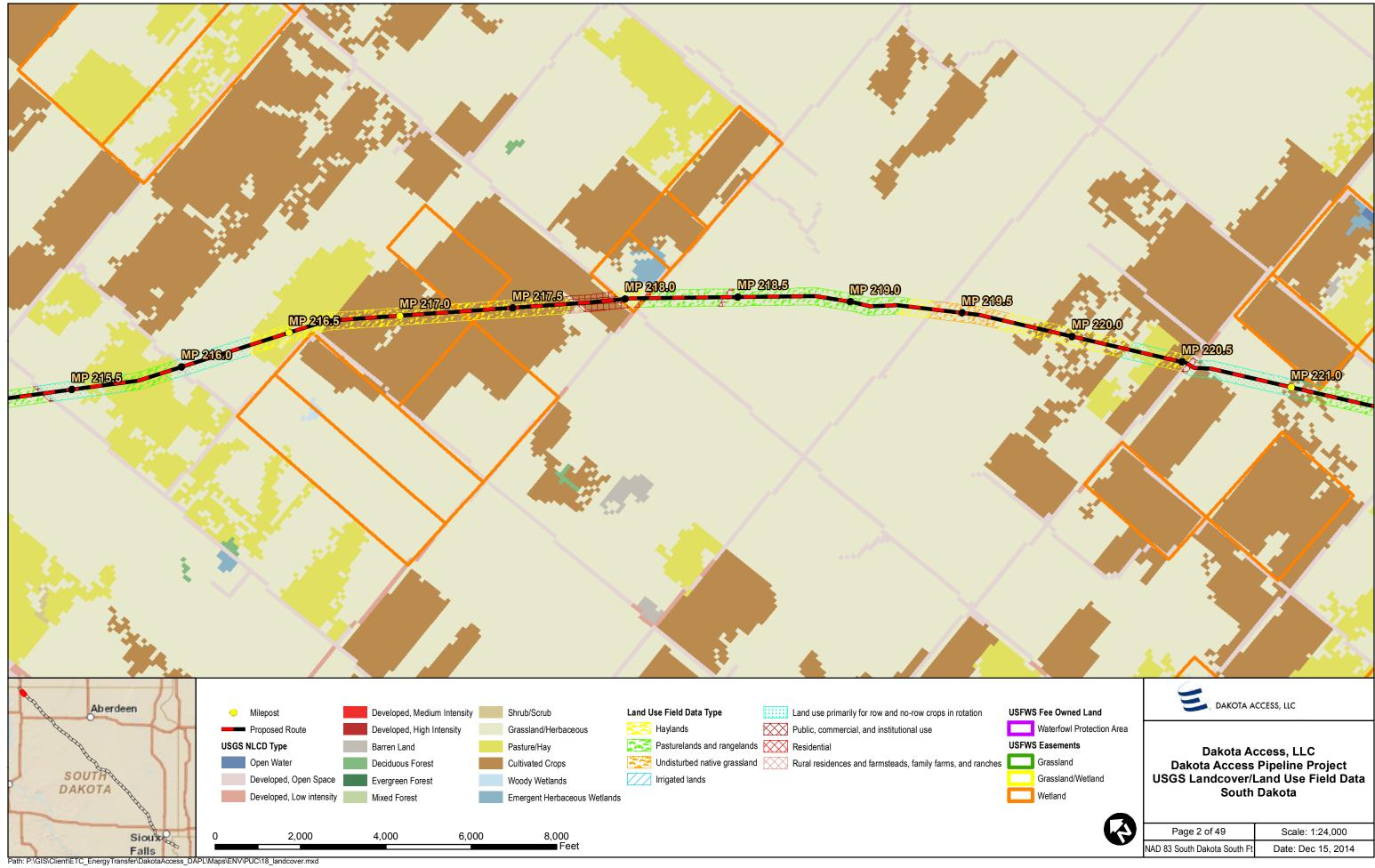
Exhibit A

Project Mapping

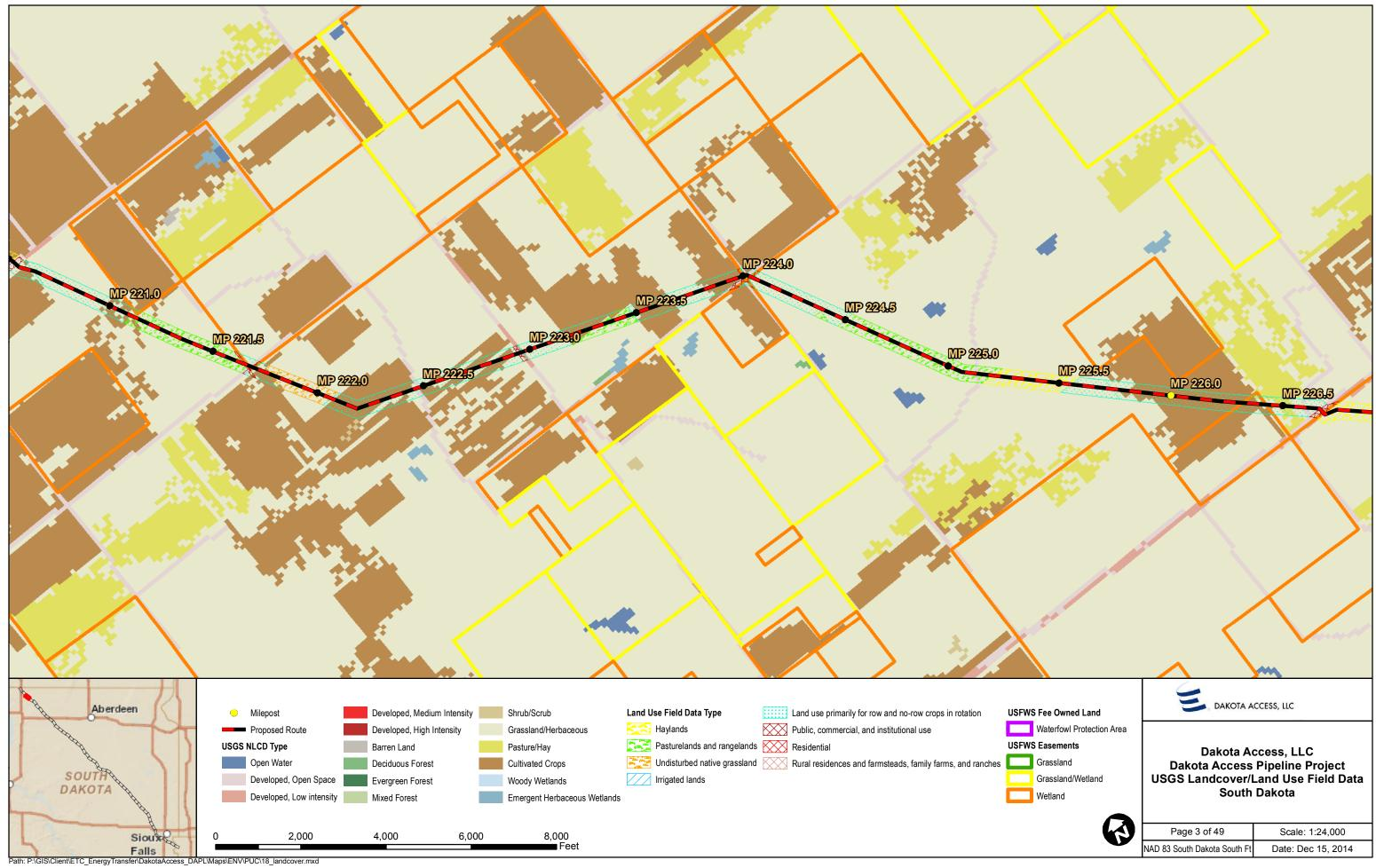
Exhibit A5

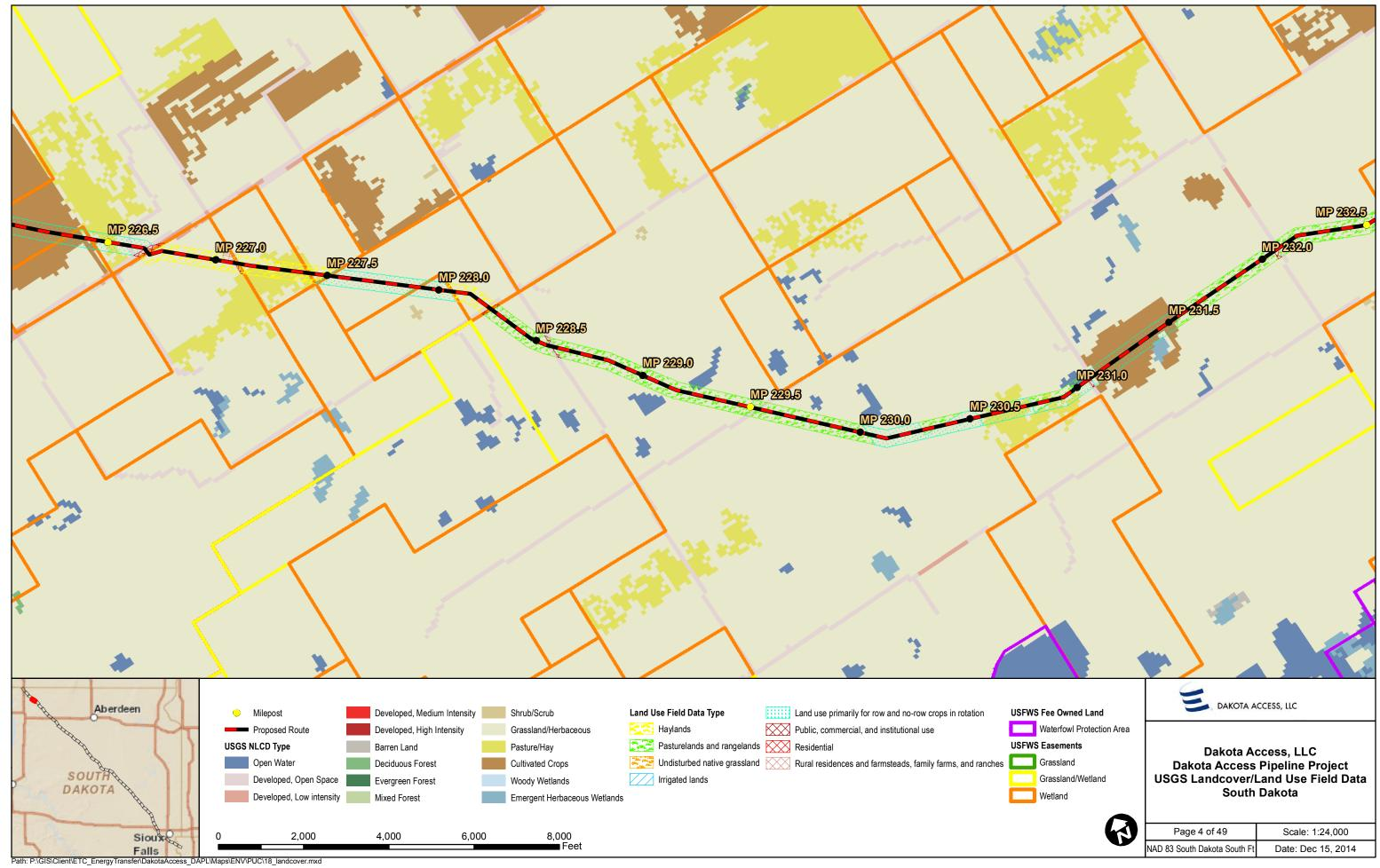
USGS Landcover/Land Use Field Data Maps

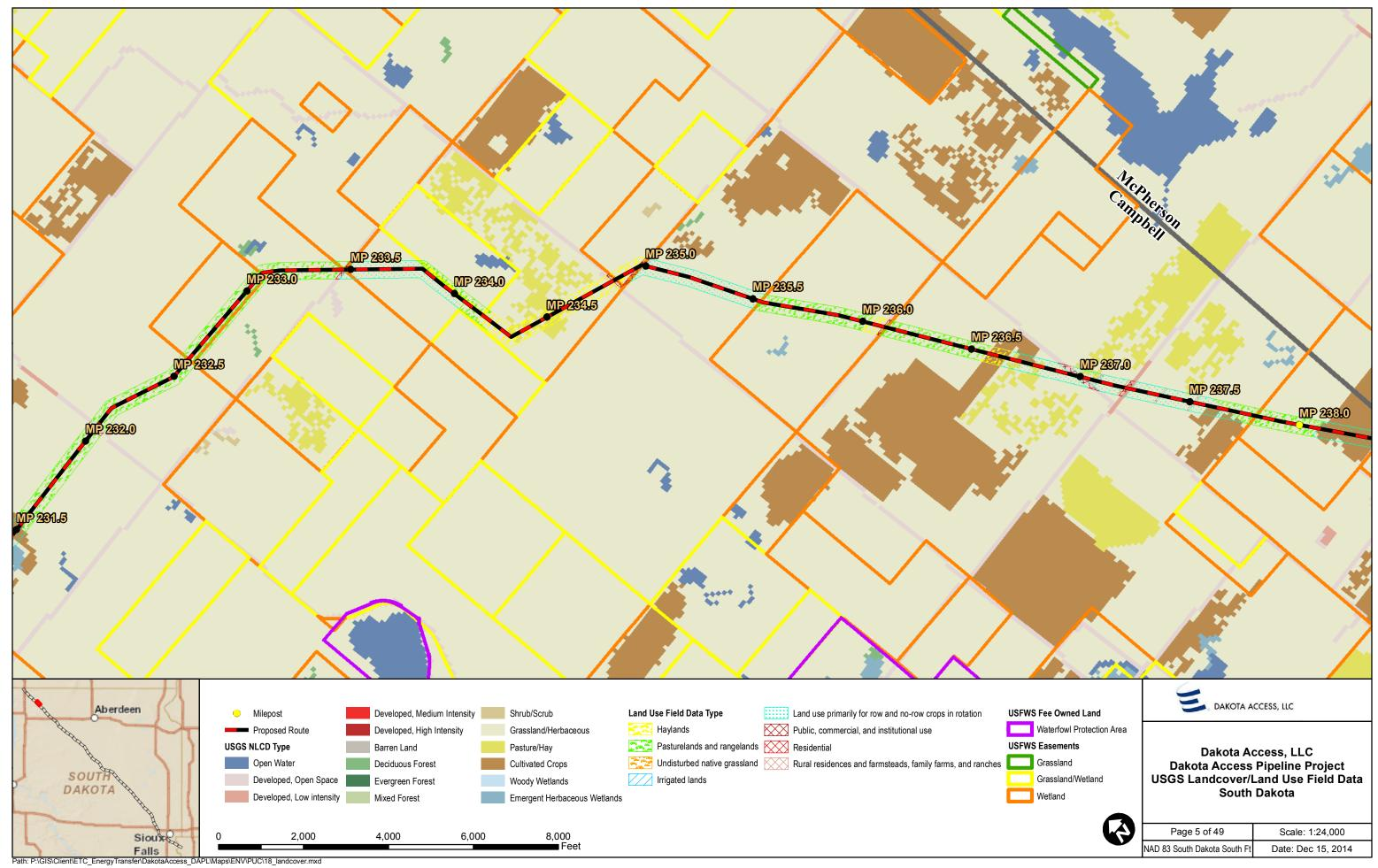


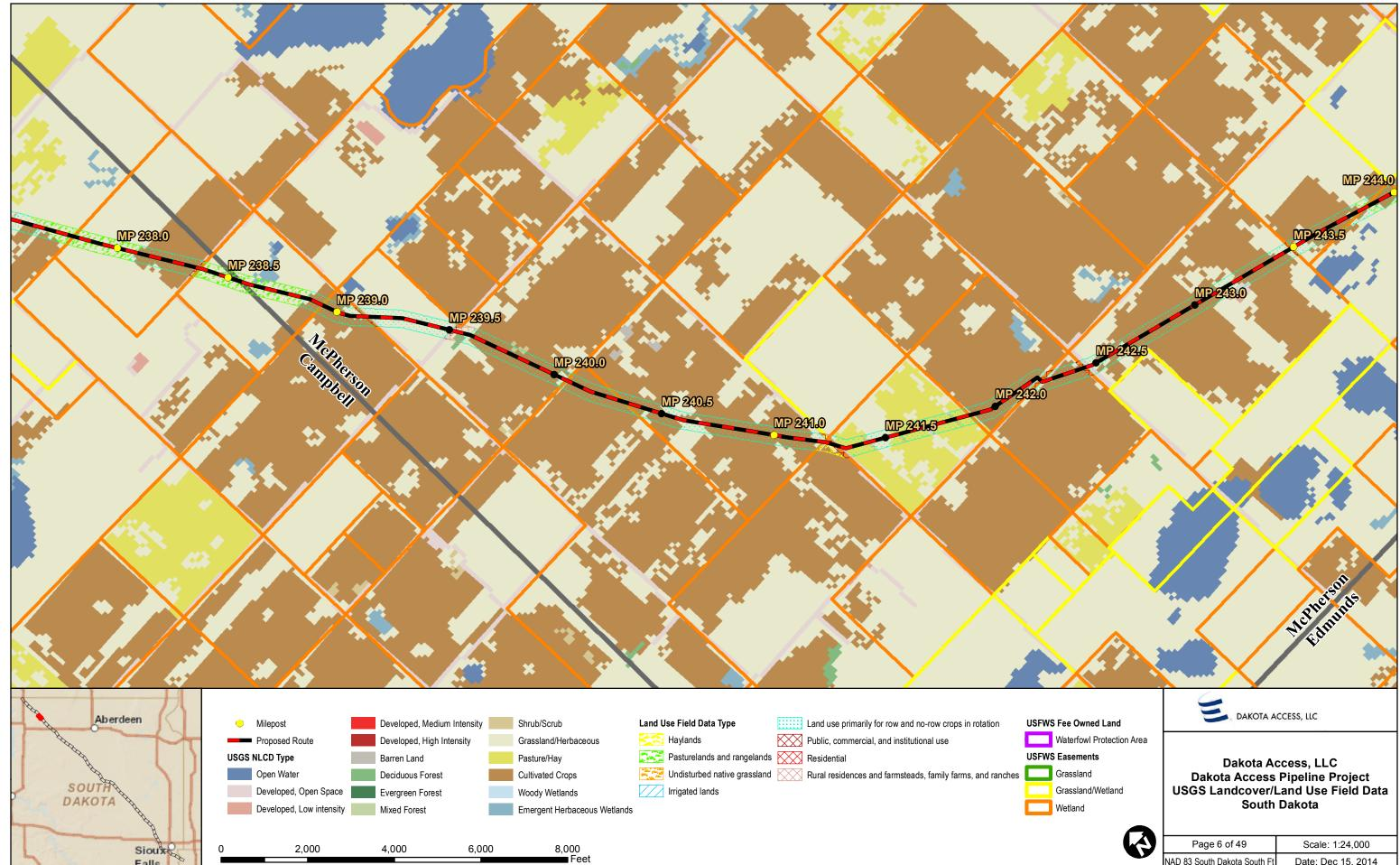


Page 2 of 49	Scale: 1:24,000
NAD 83 South Dakota South Ft	Date: Dec 15, 2014







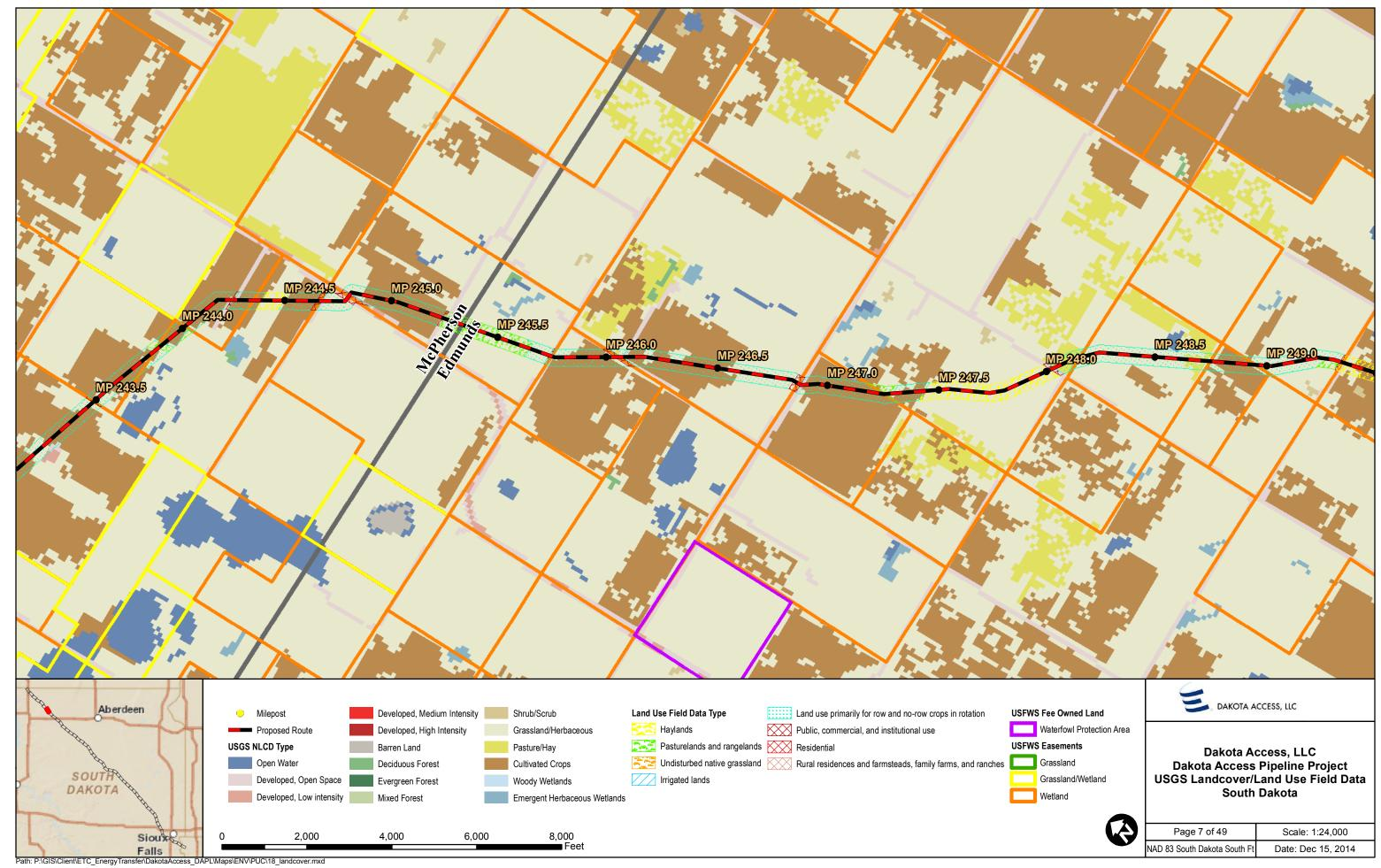


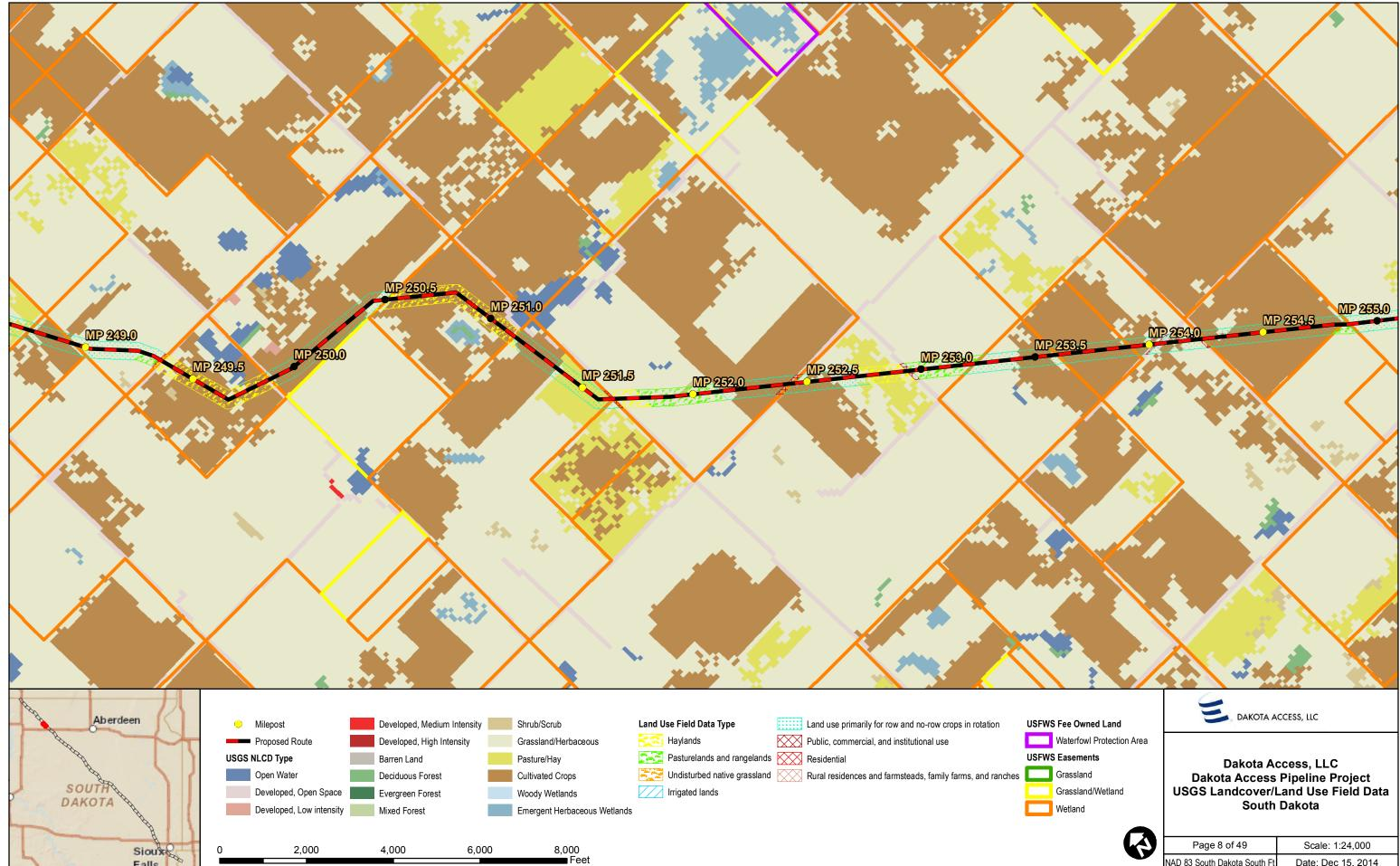
 Falls

 Path: P:\GIS\Client\ETC_EnergyTransfer\DakotaAccess_DAPL\Maps\ENV\PUC\18_landcover.mxd

-		
		2
	\mathbf{A}	
· •		\checkmark

Page 6 of 49	Scale: 1:24,000
NAD 83 South Dakota South Ft	Date: Dec 15, 2014

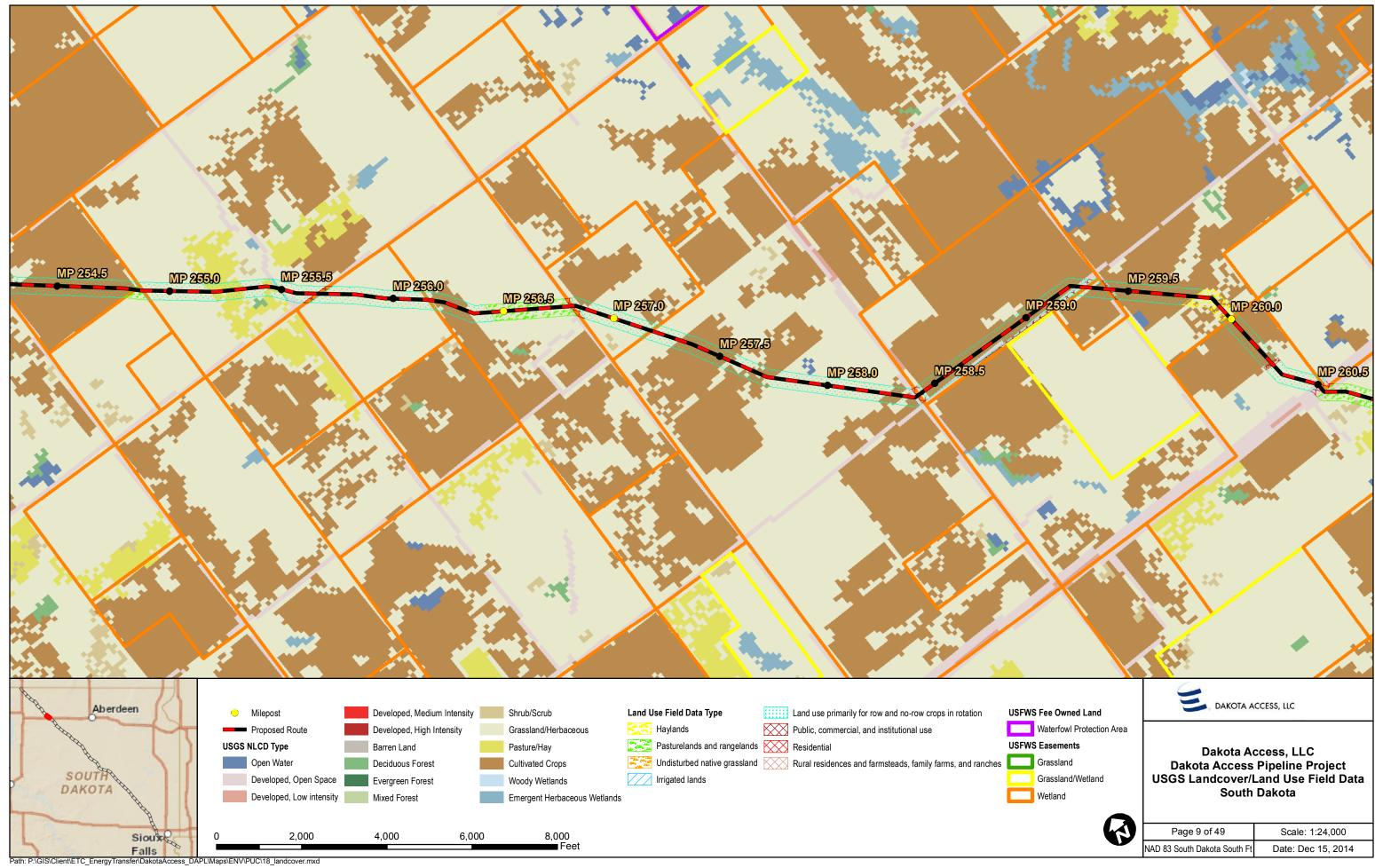




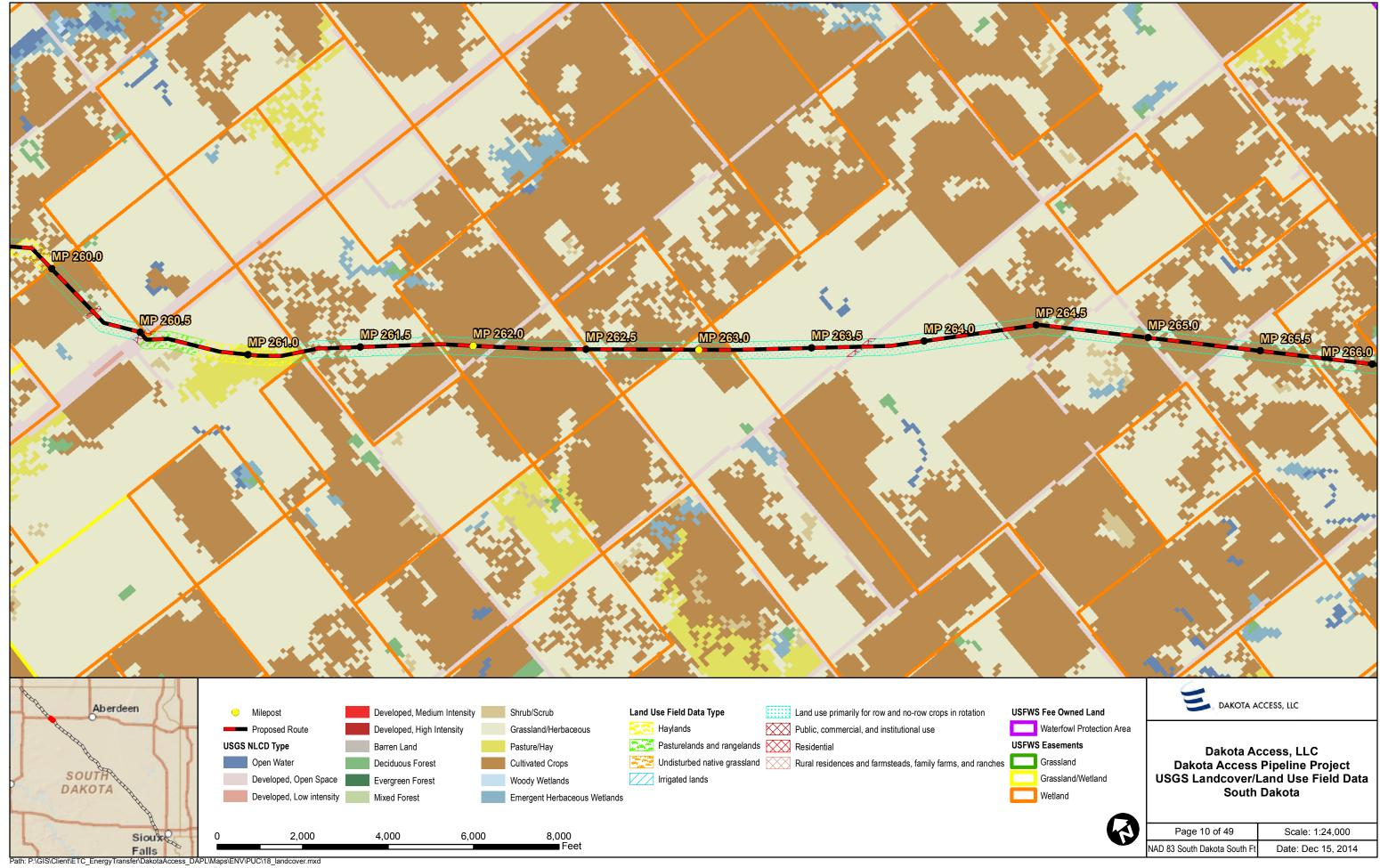
 Falls

 Path: P:\GIS\Client\ETC_EnergyTransfer\DakotaAccess_DAPL\Maps\ENV\PUC\18_landcover.mxd

Page 8 of 49	Scale: 1:24,000
NAD 83 South Dakota South Ft	Date: Dec 15, 2014

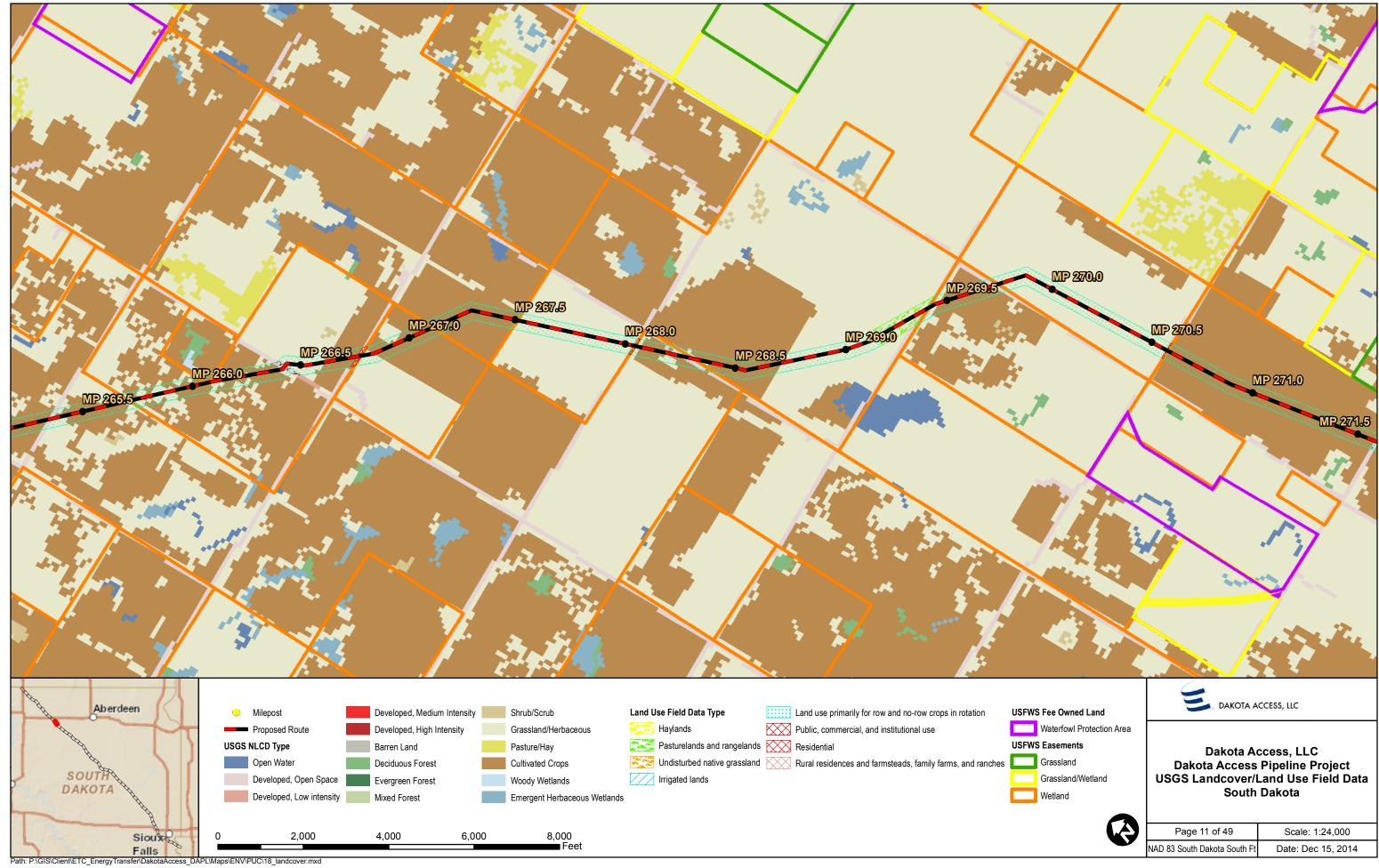


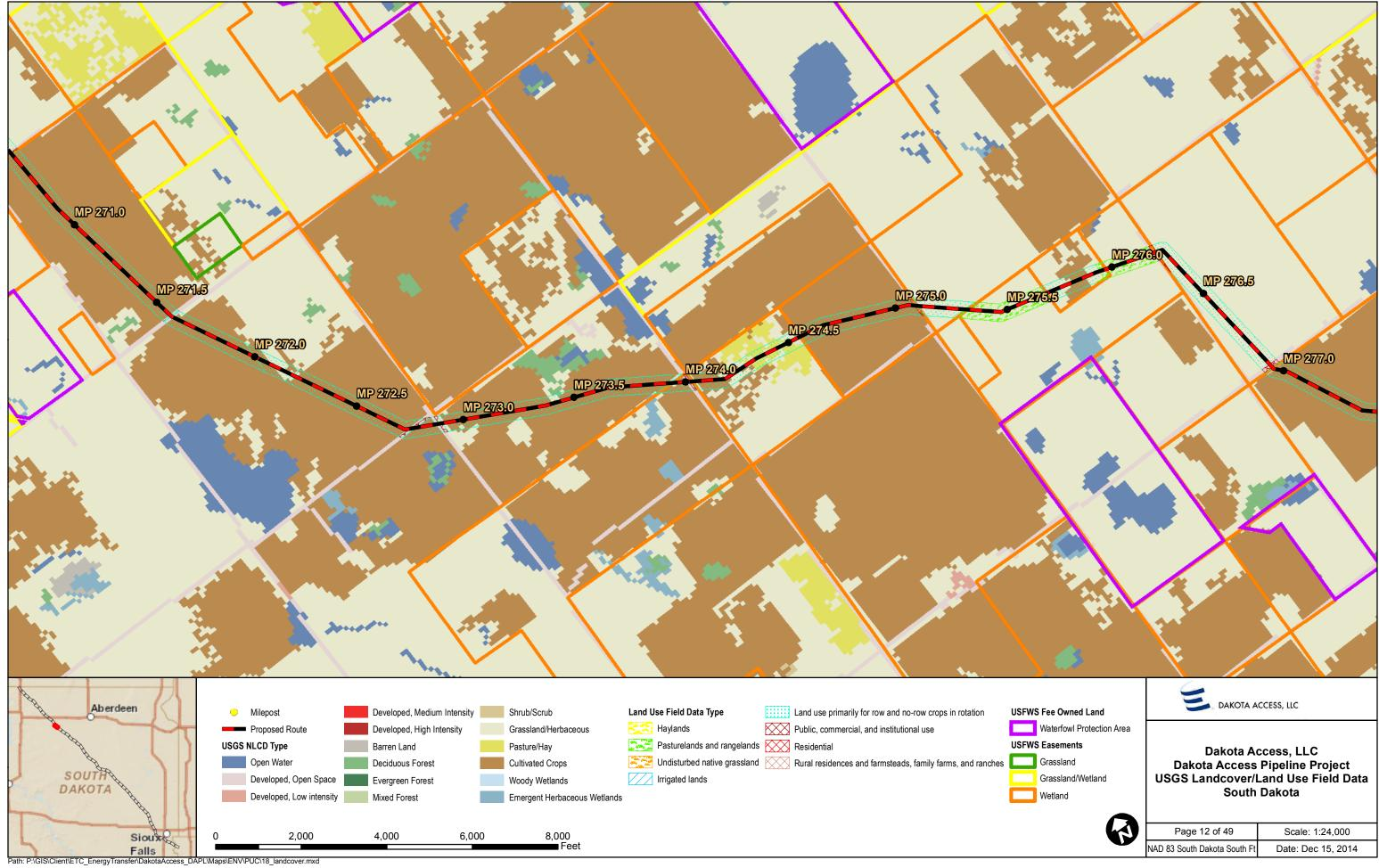
NAD 83 South Dakota South Ft Date: Dec 15, 2014



l
I
l

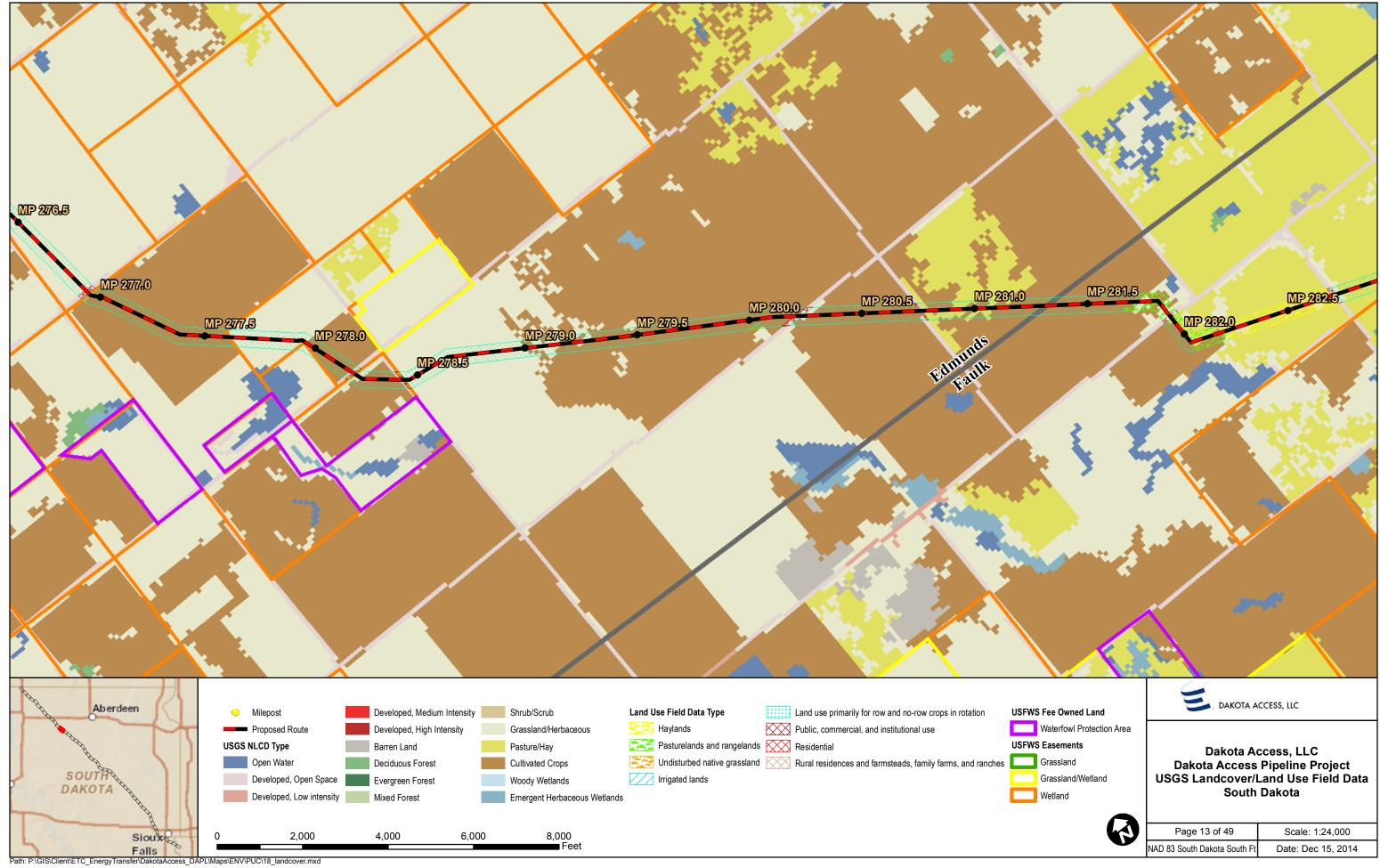
Page 10 of 49	Scale: 1:24,000
VAD 83 South Dakota South Ft	Date: Dec 15, 2014

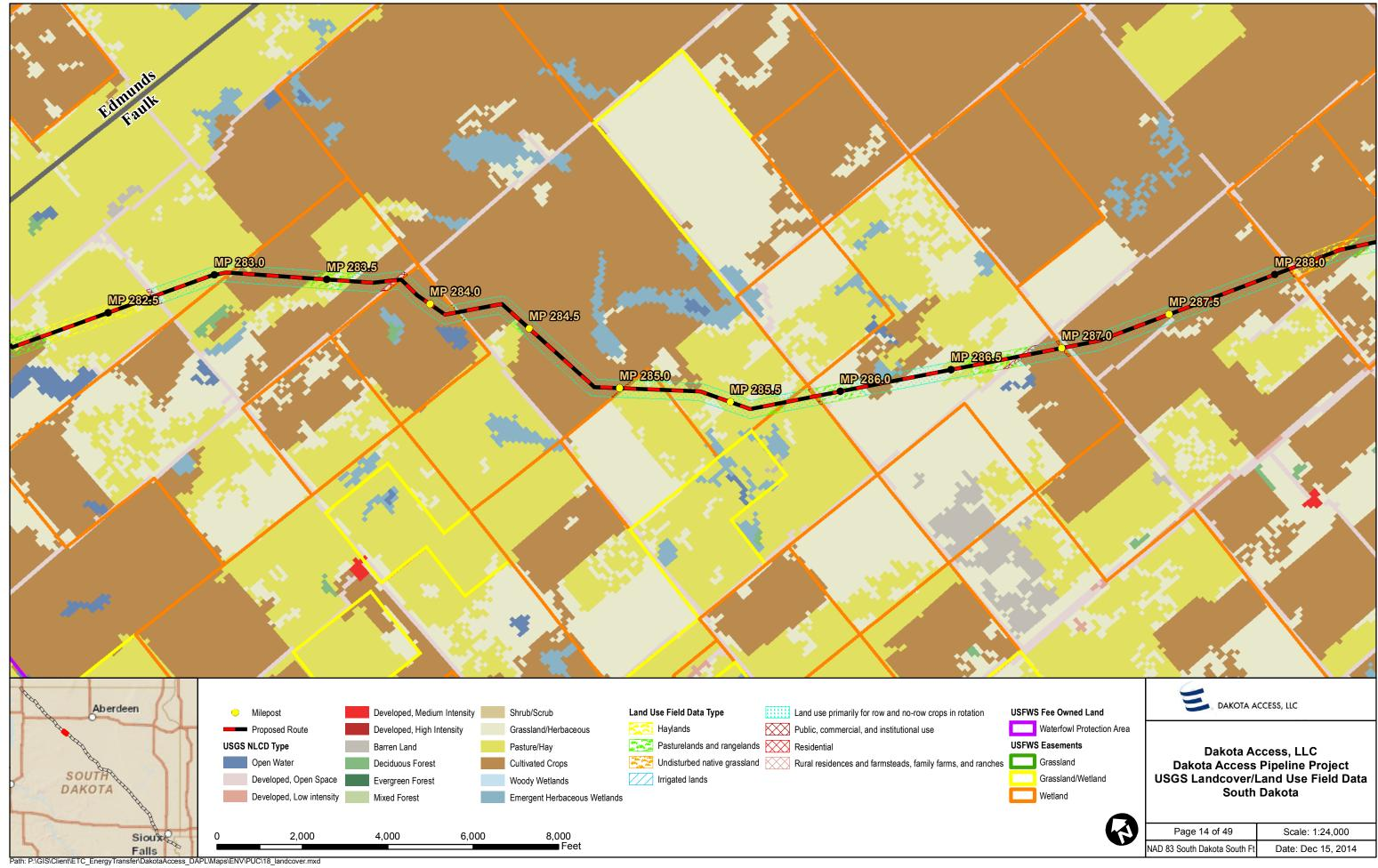




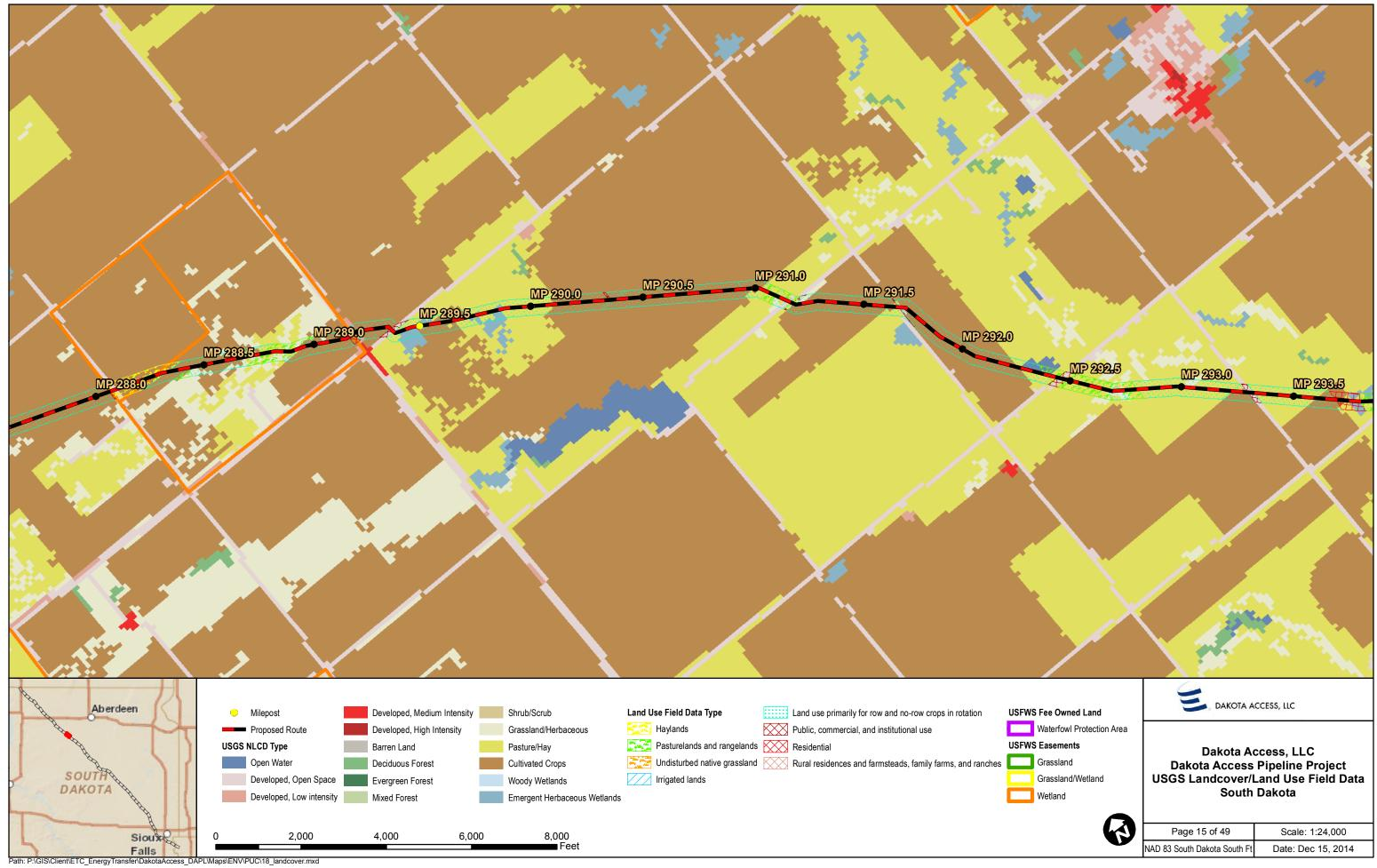
Ĺ	
	D

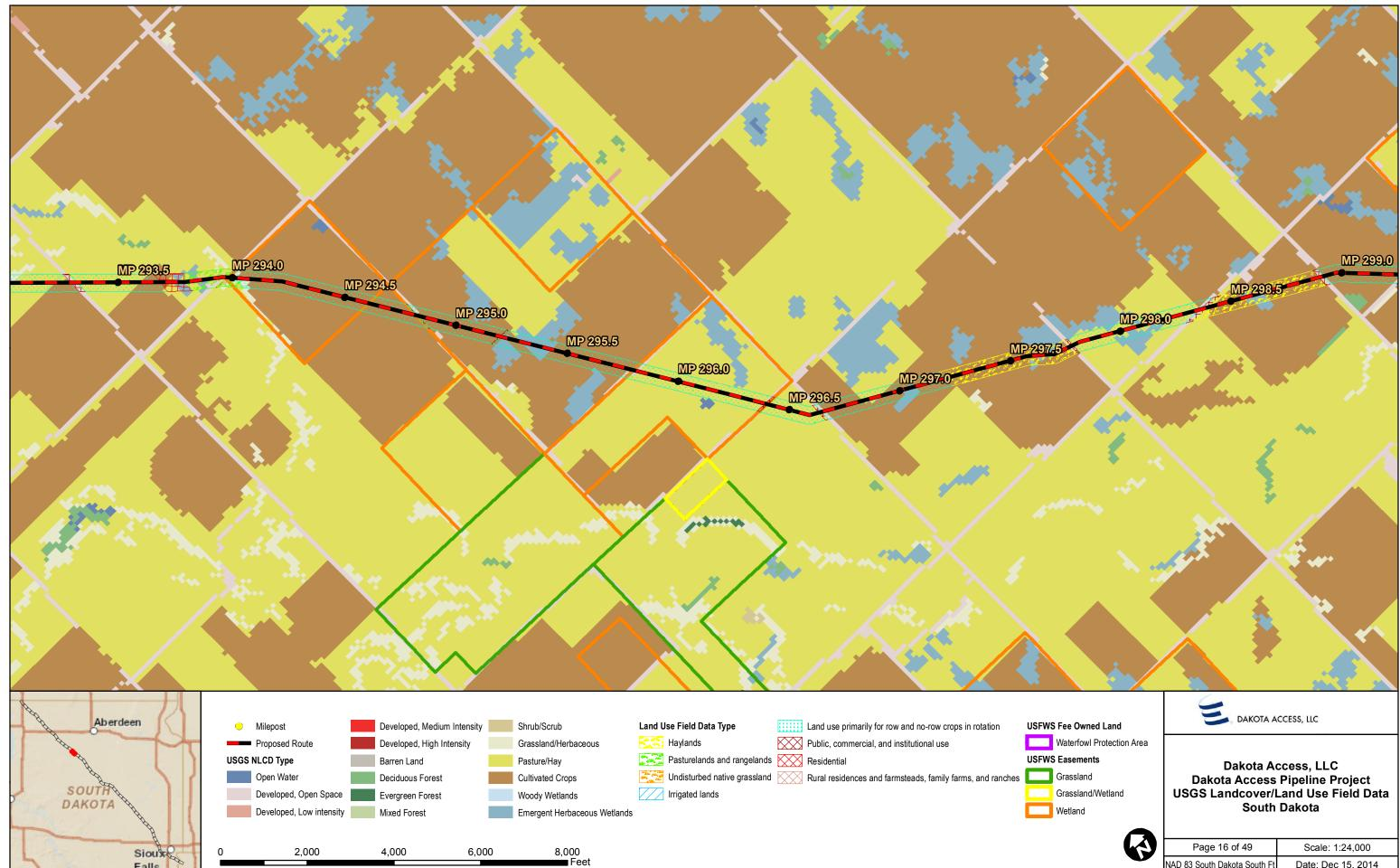
Page 12 of 49	Scale: 1:24,000
D 83 South Dakota South Ft	Date: Dec 15, 2014





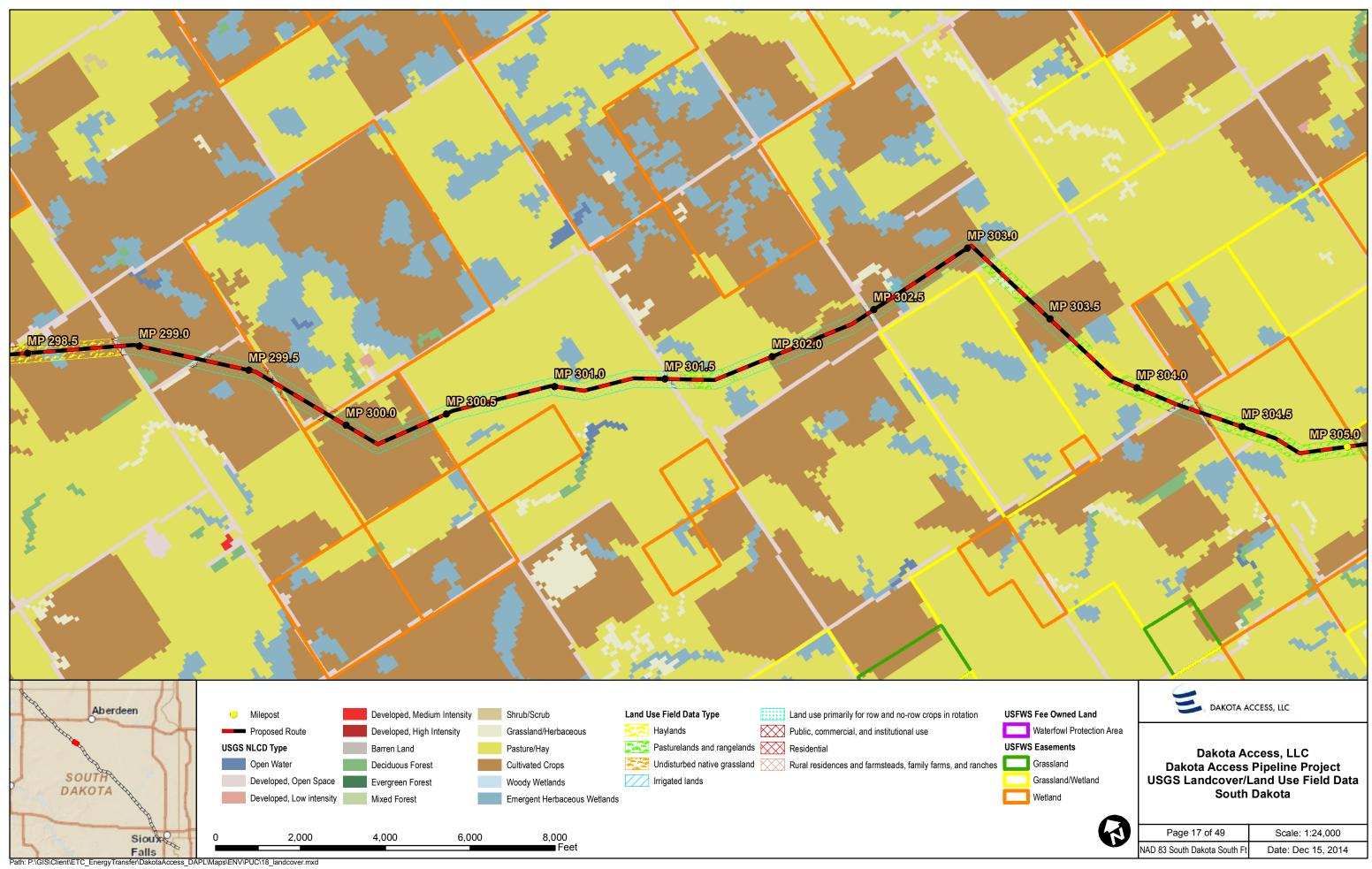
Page 14 of 49	Scale: 1:24,000
NAD 83 South Dakota South Ft	Date: Dec 15, 2014

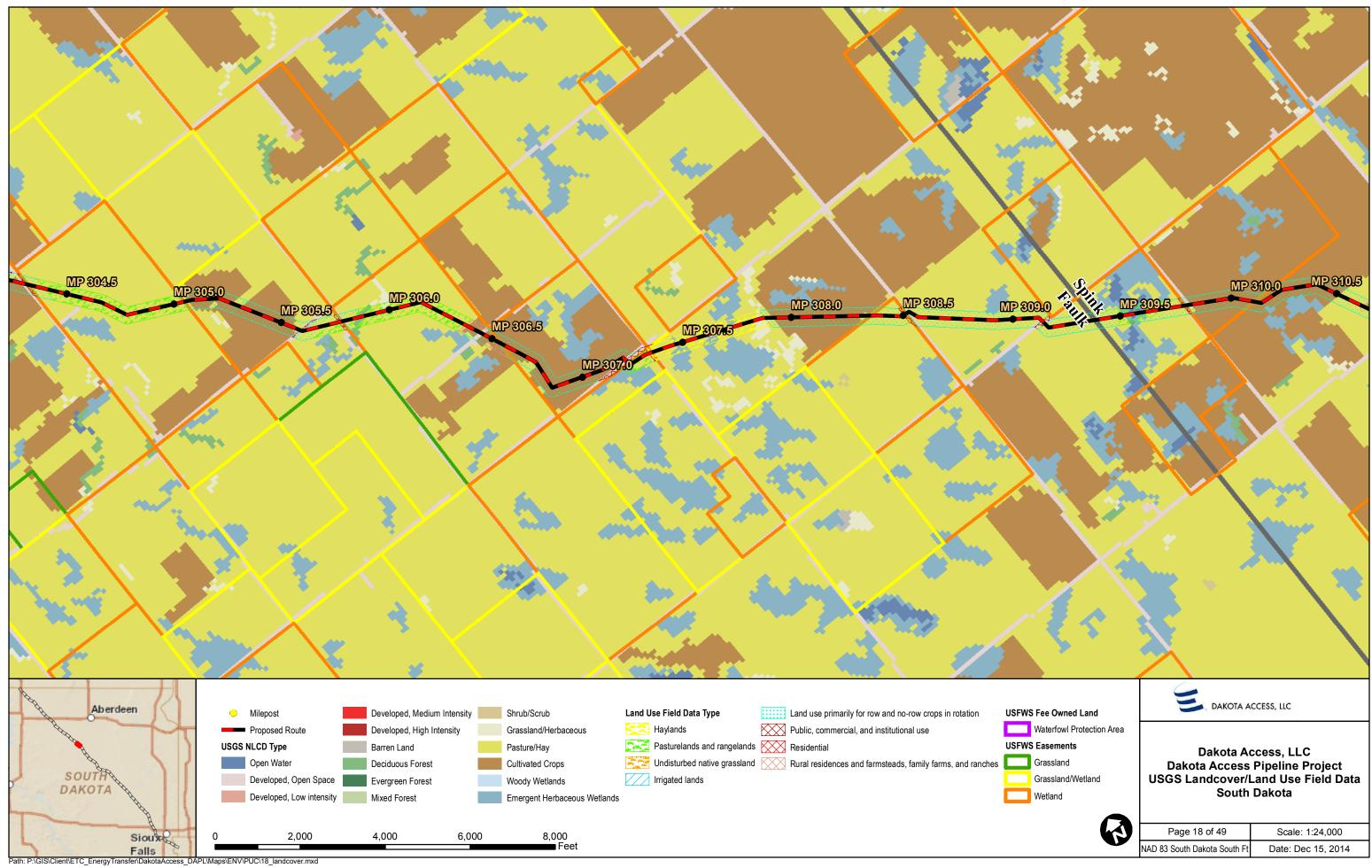


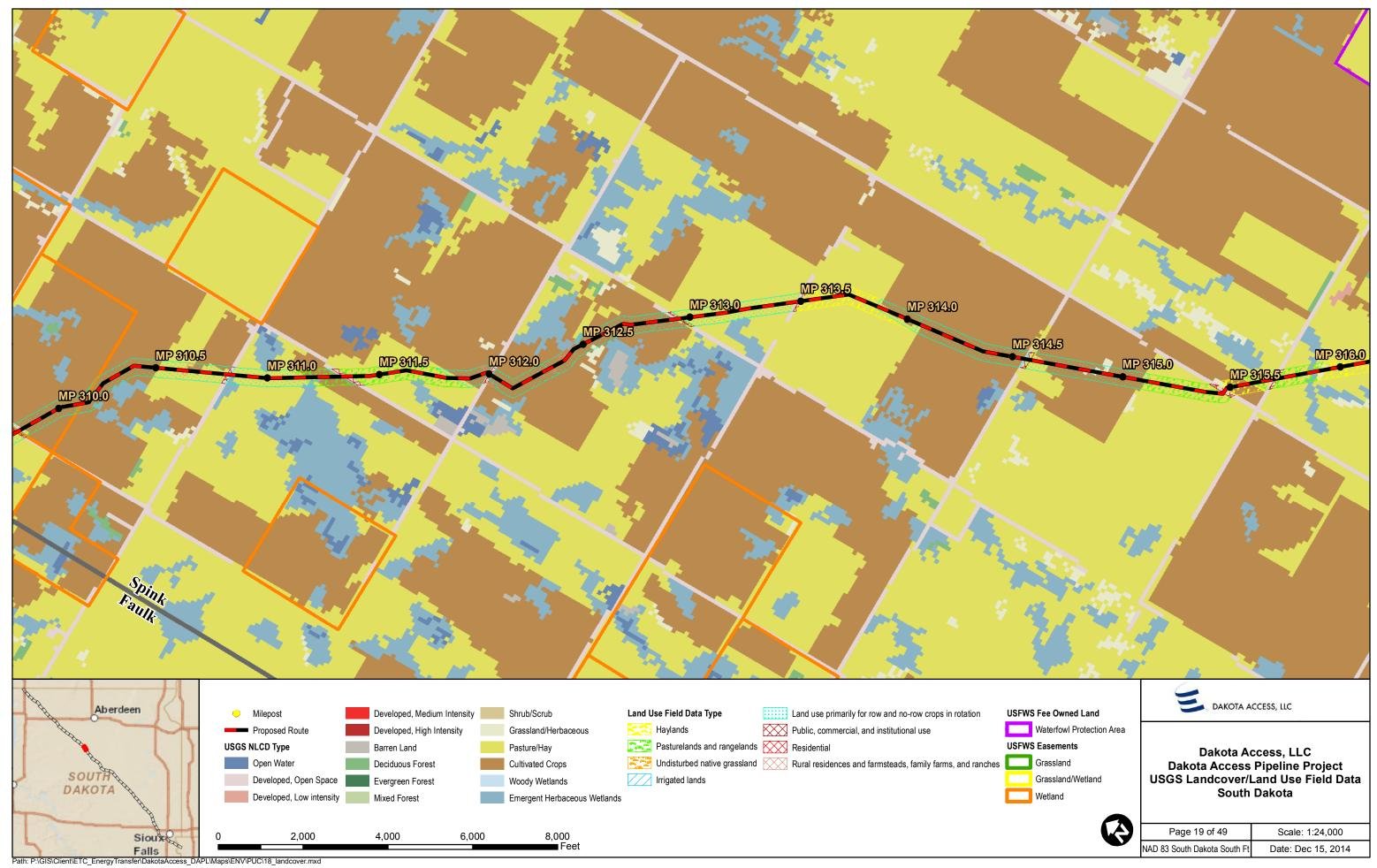


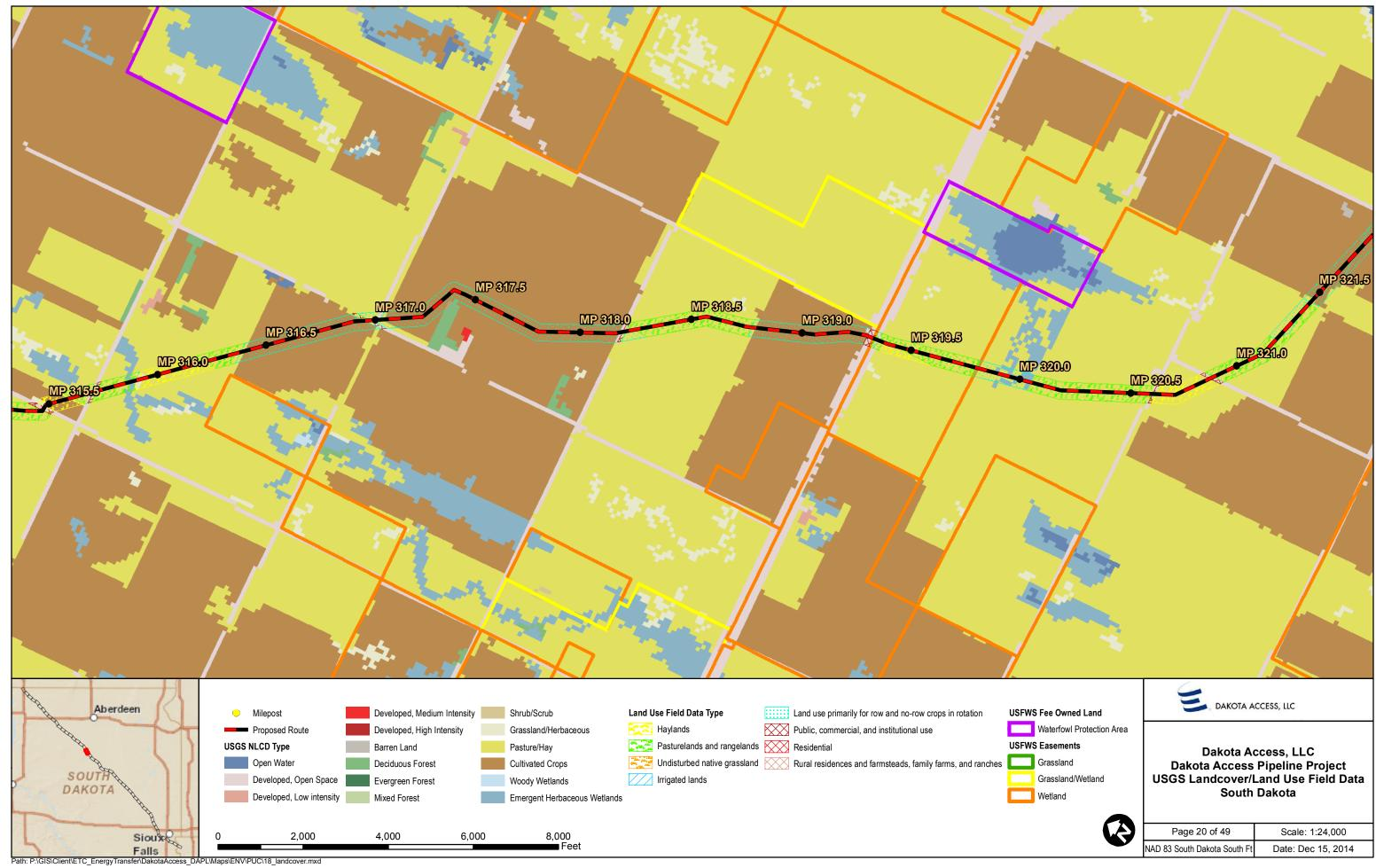
Path: P:\GIS\Client\ETC_EnergyTransfer\DakotaAccess_DAPL\Maps\ENV\PUC\18_landcover.mxd

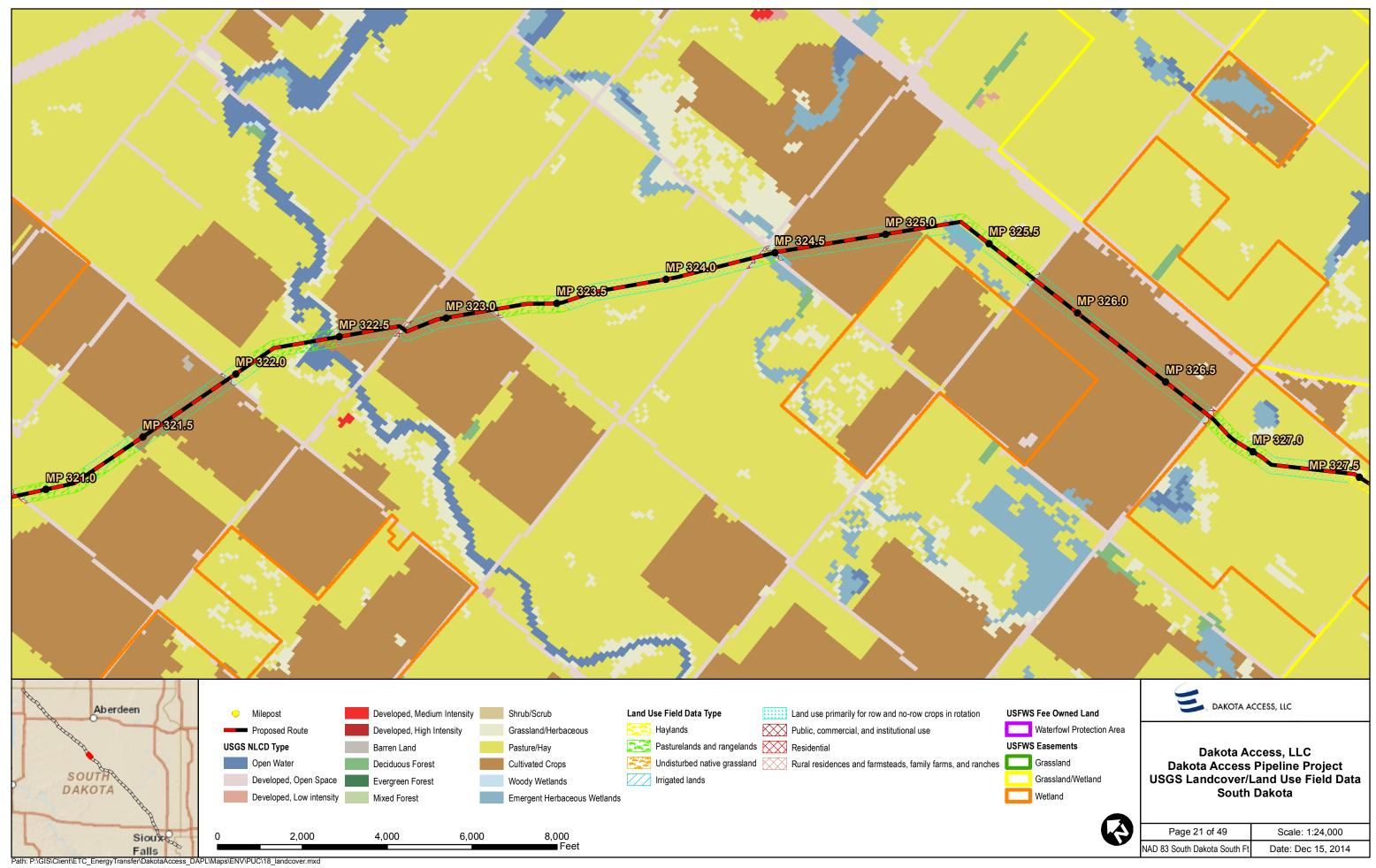
Page 16 of 49	Scale: 1:24,000
AD 83 South Dakota South Ft	Date: Dec 15, 2014

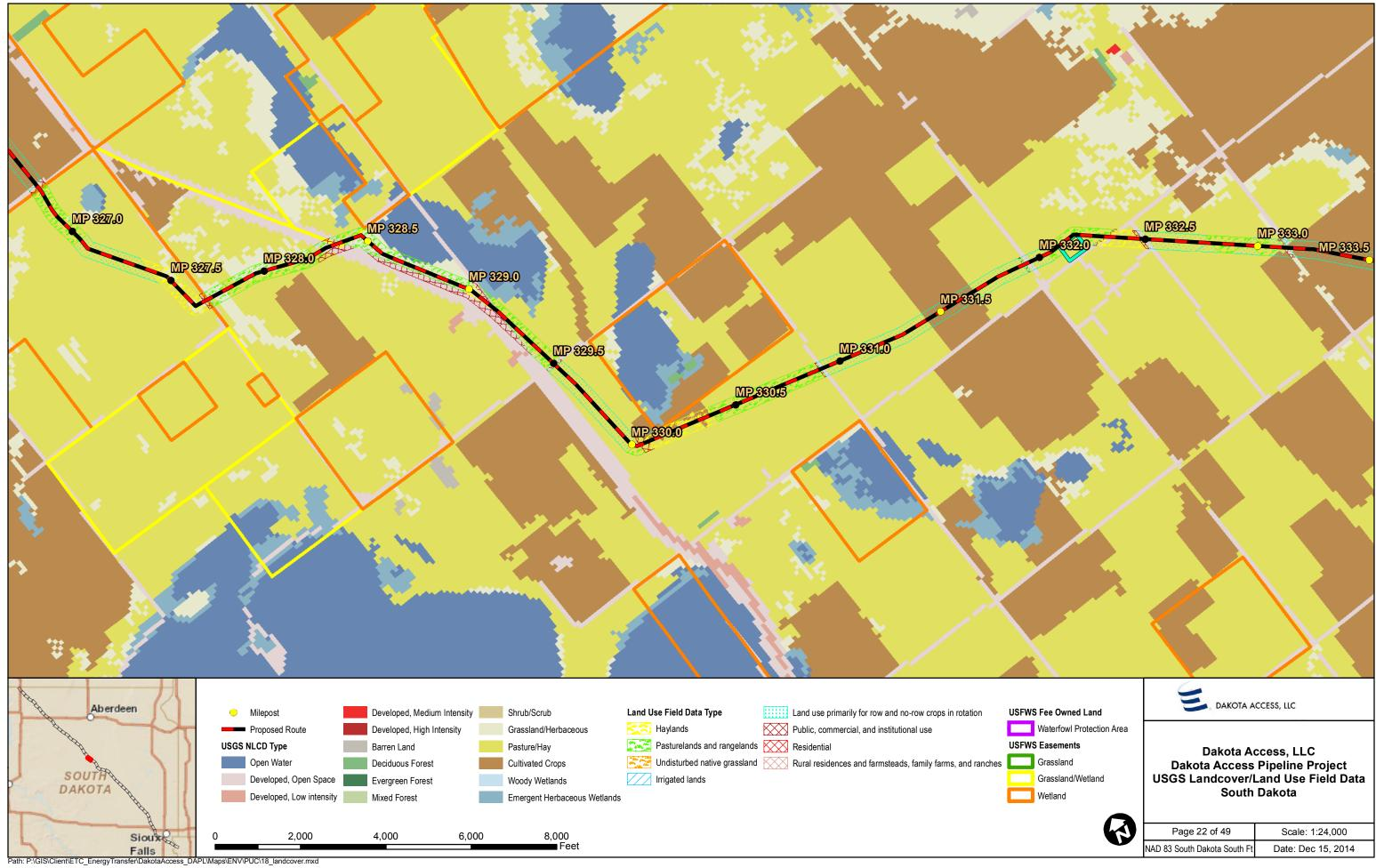


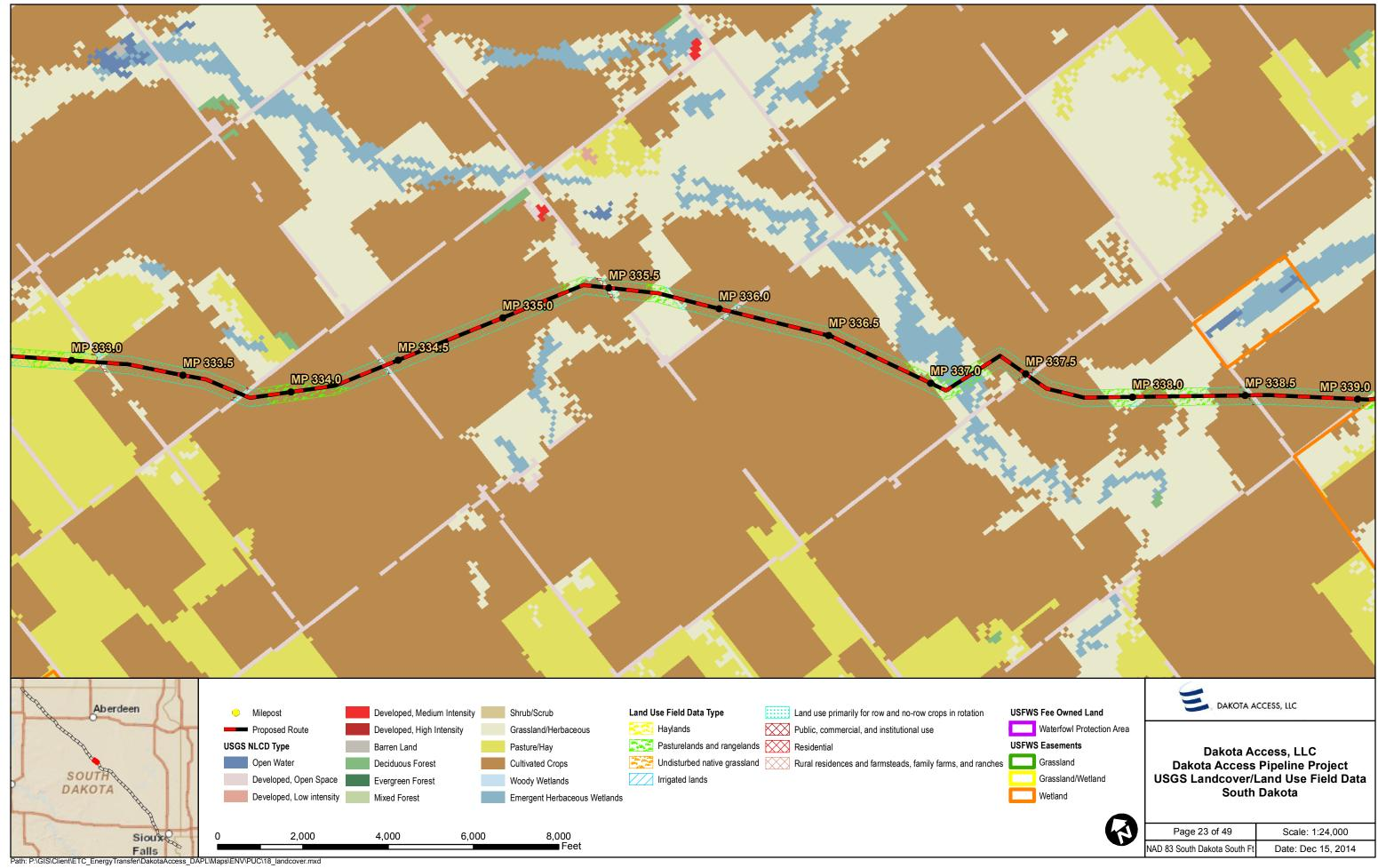


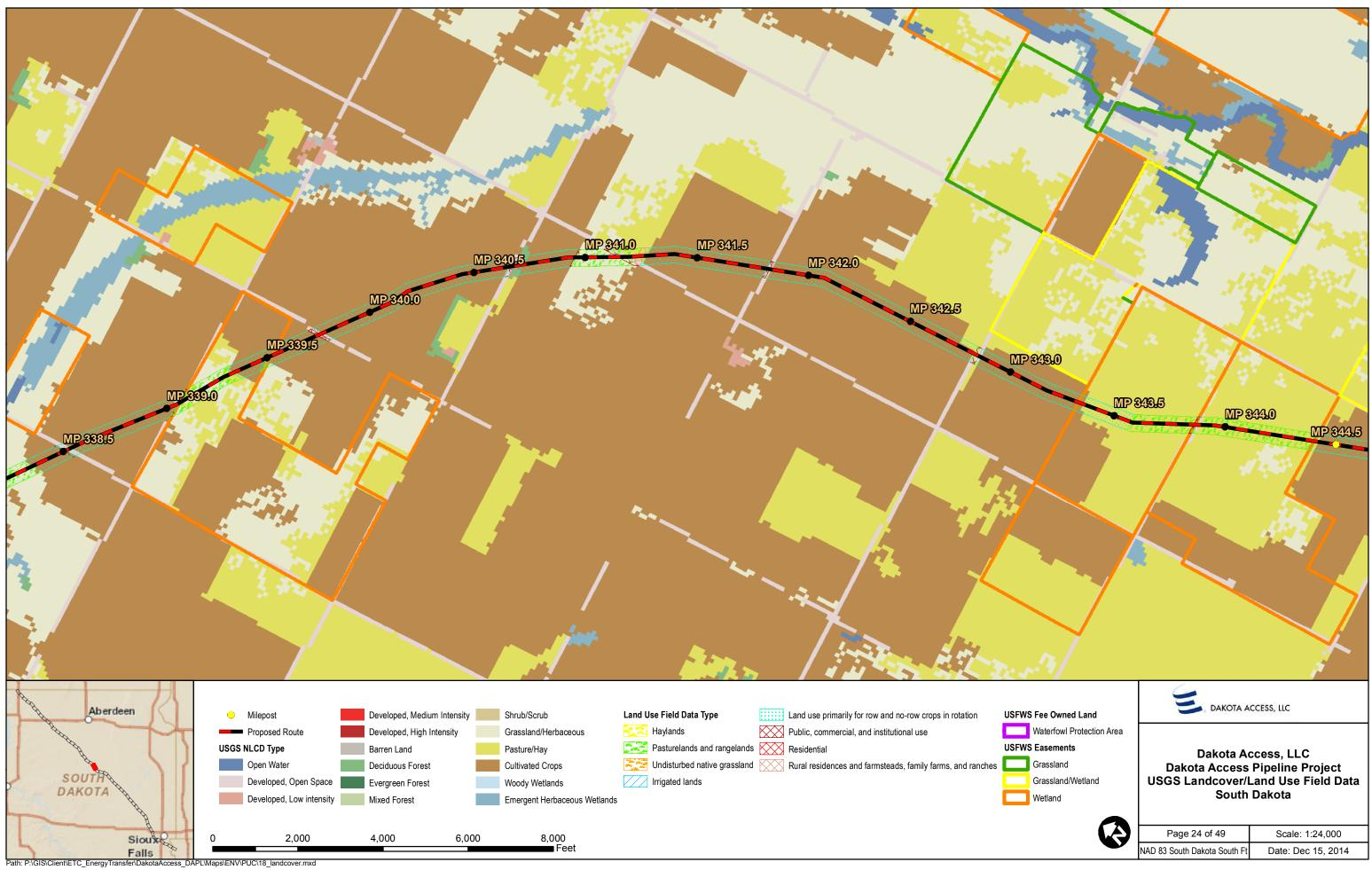


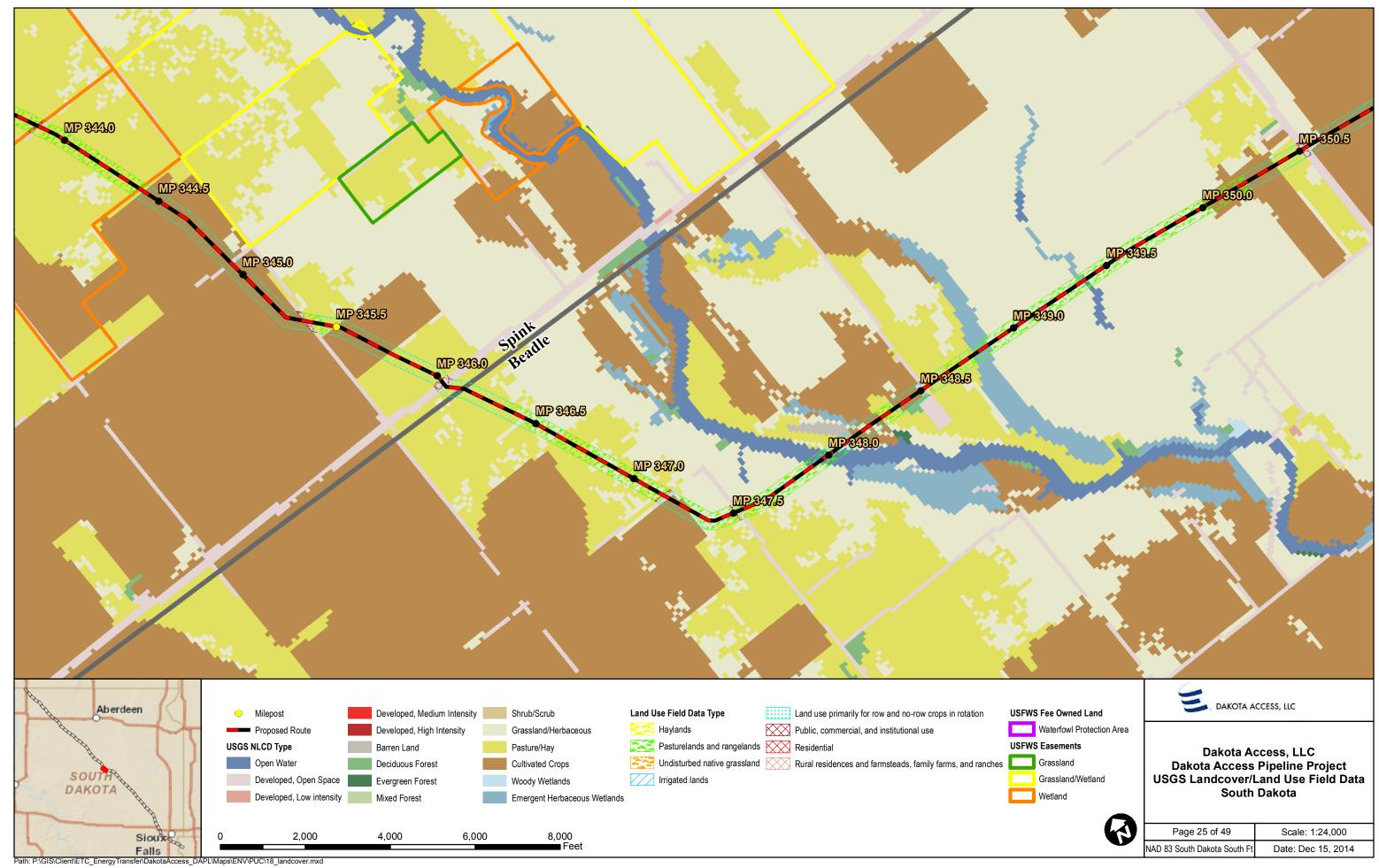


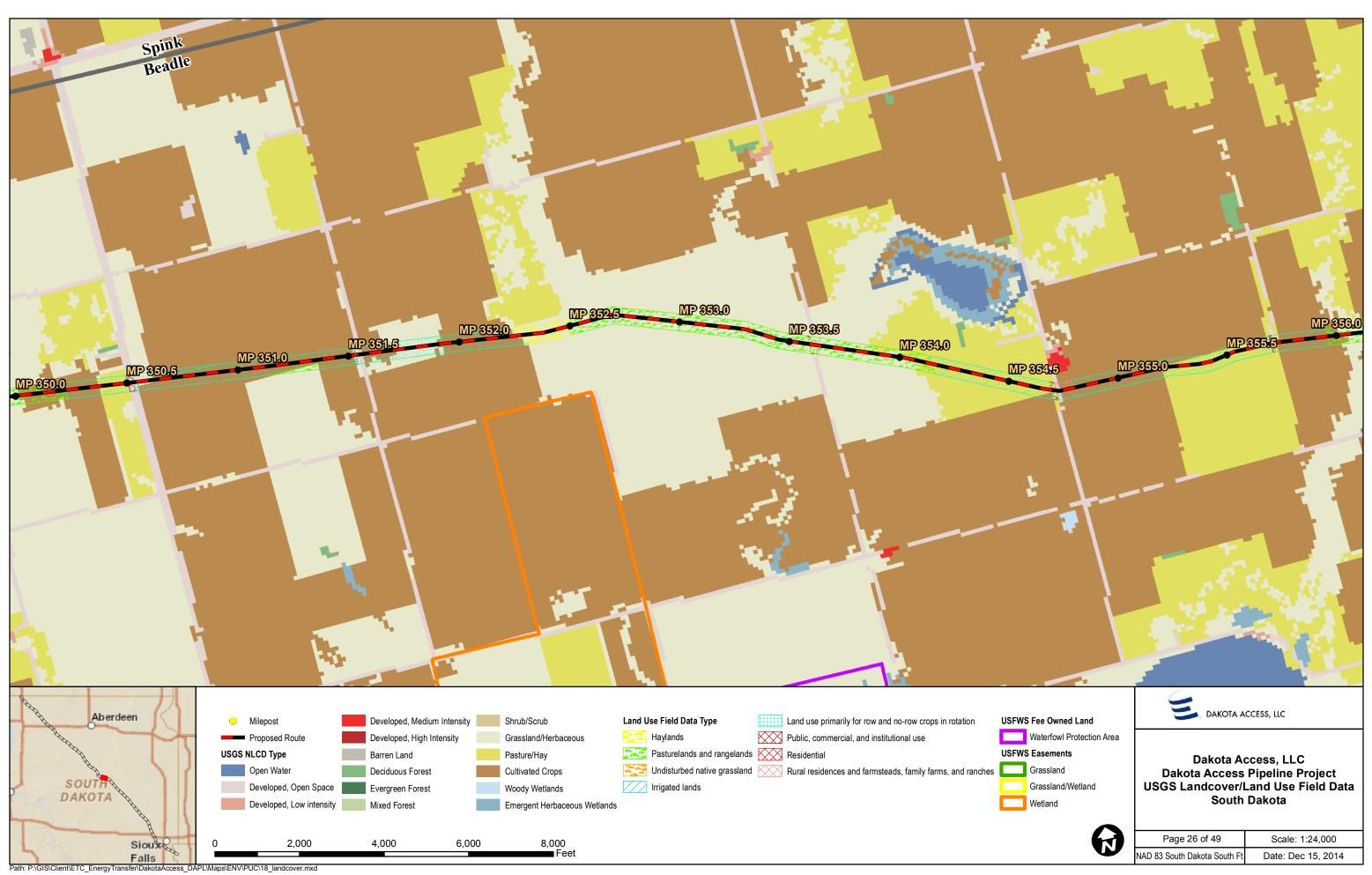


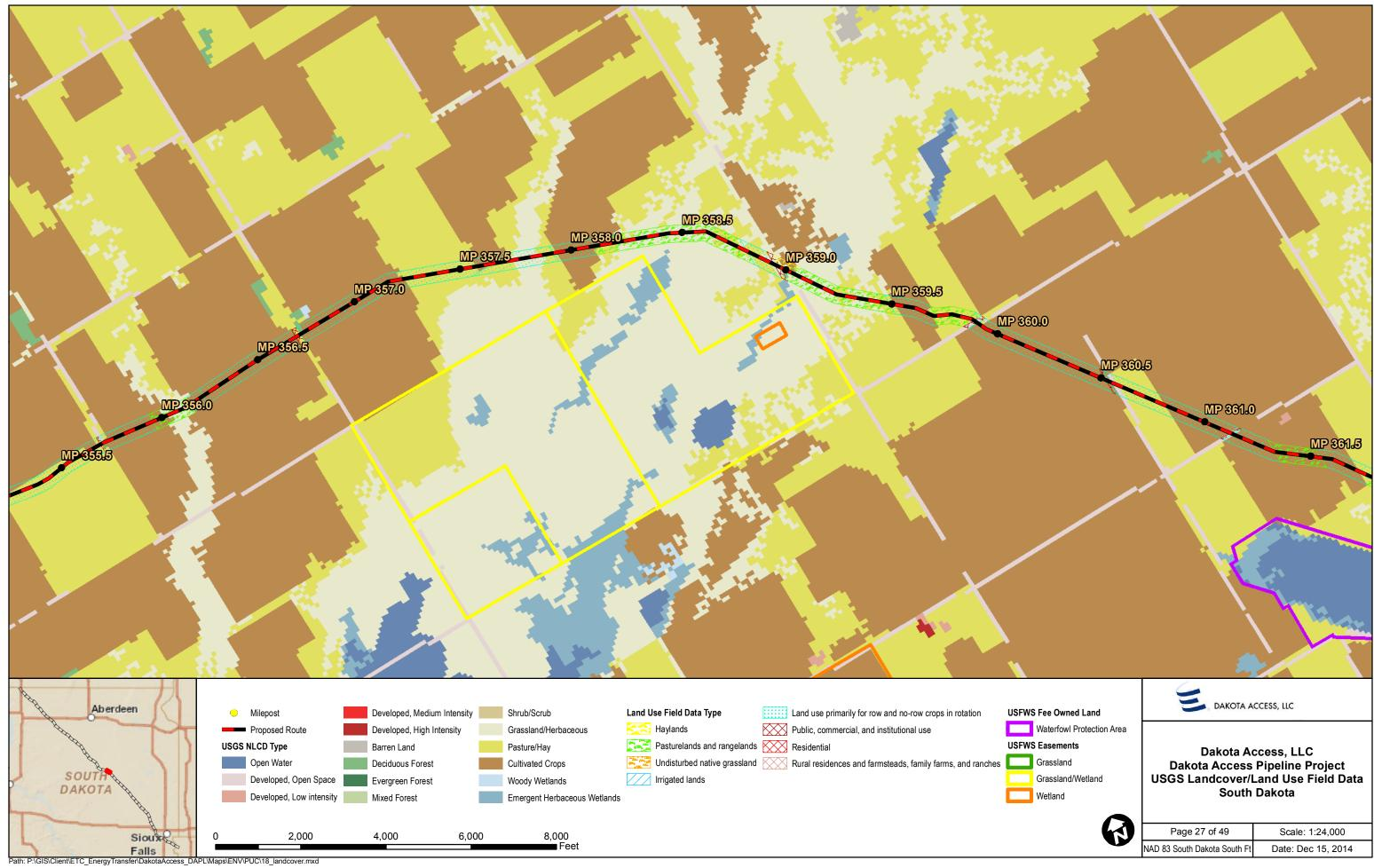


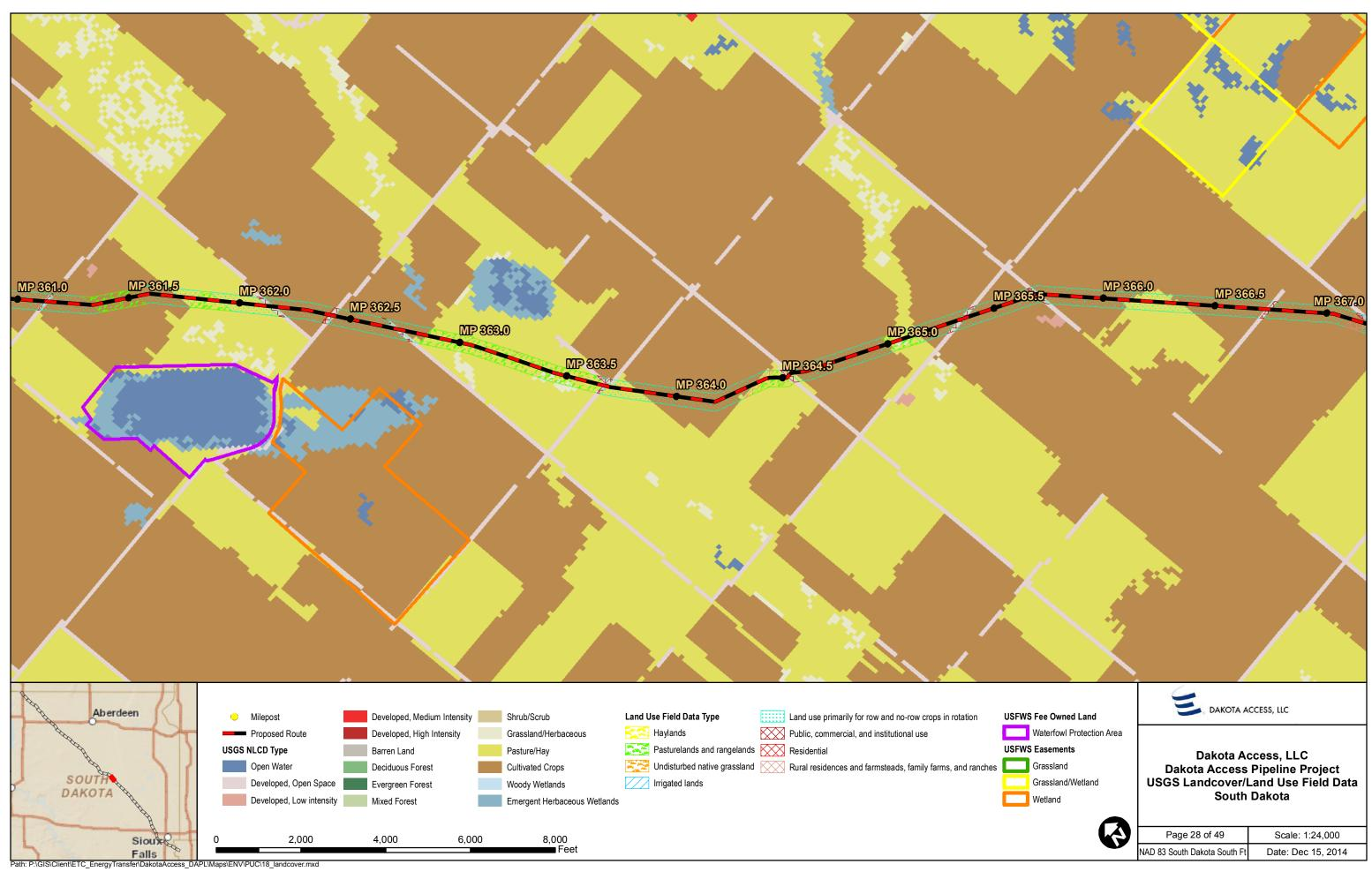


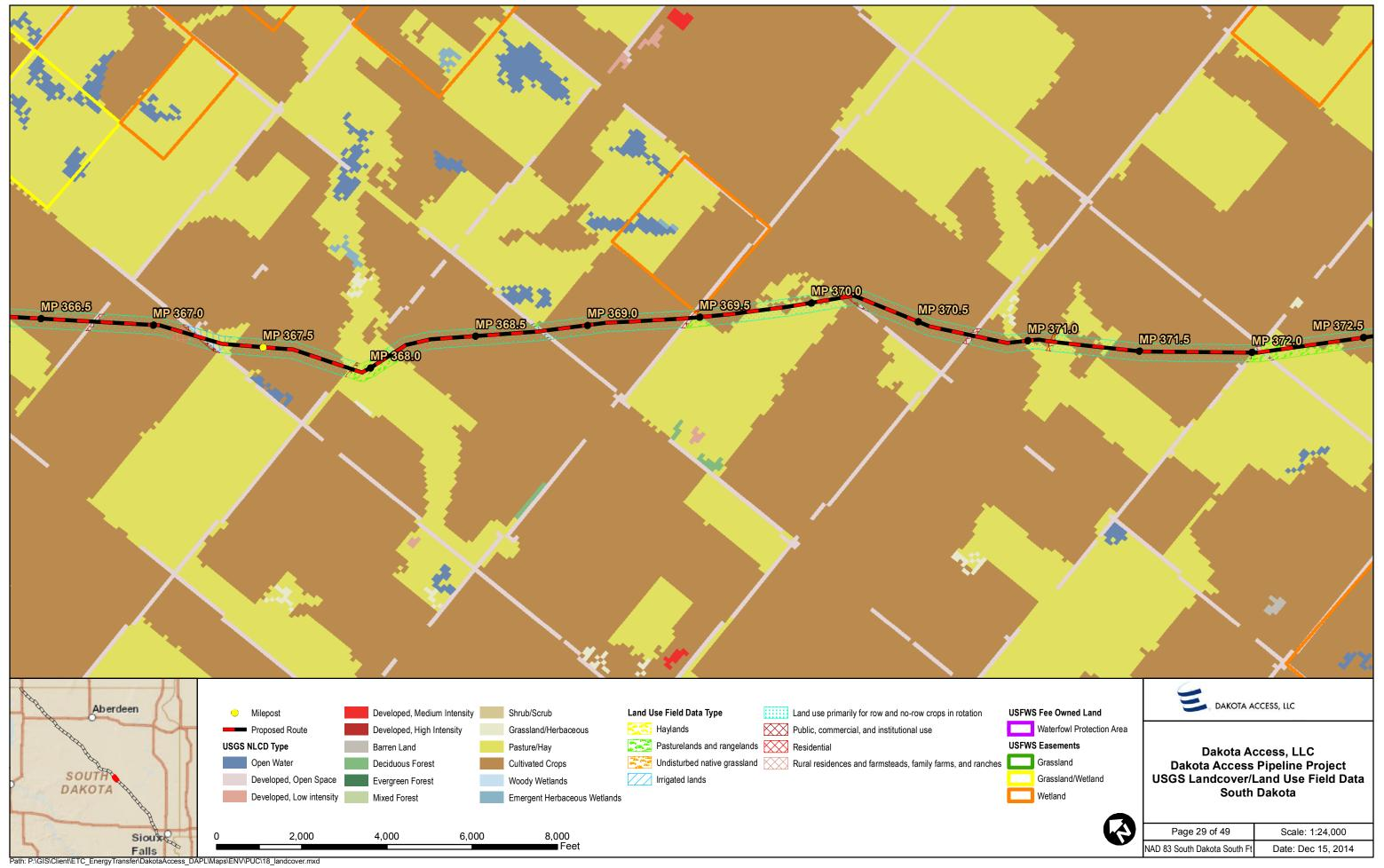


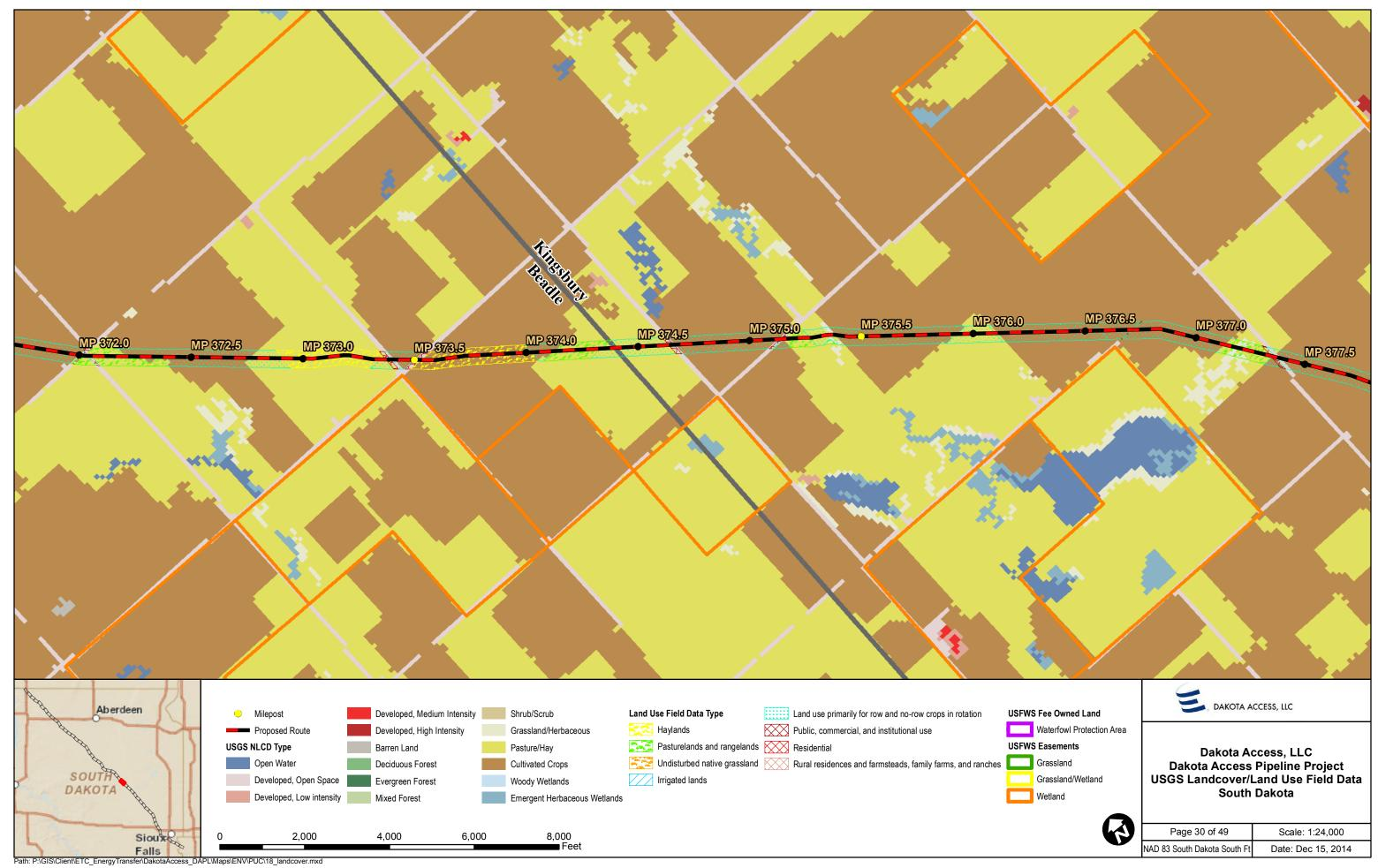


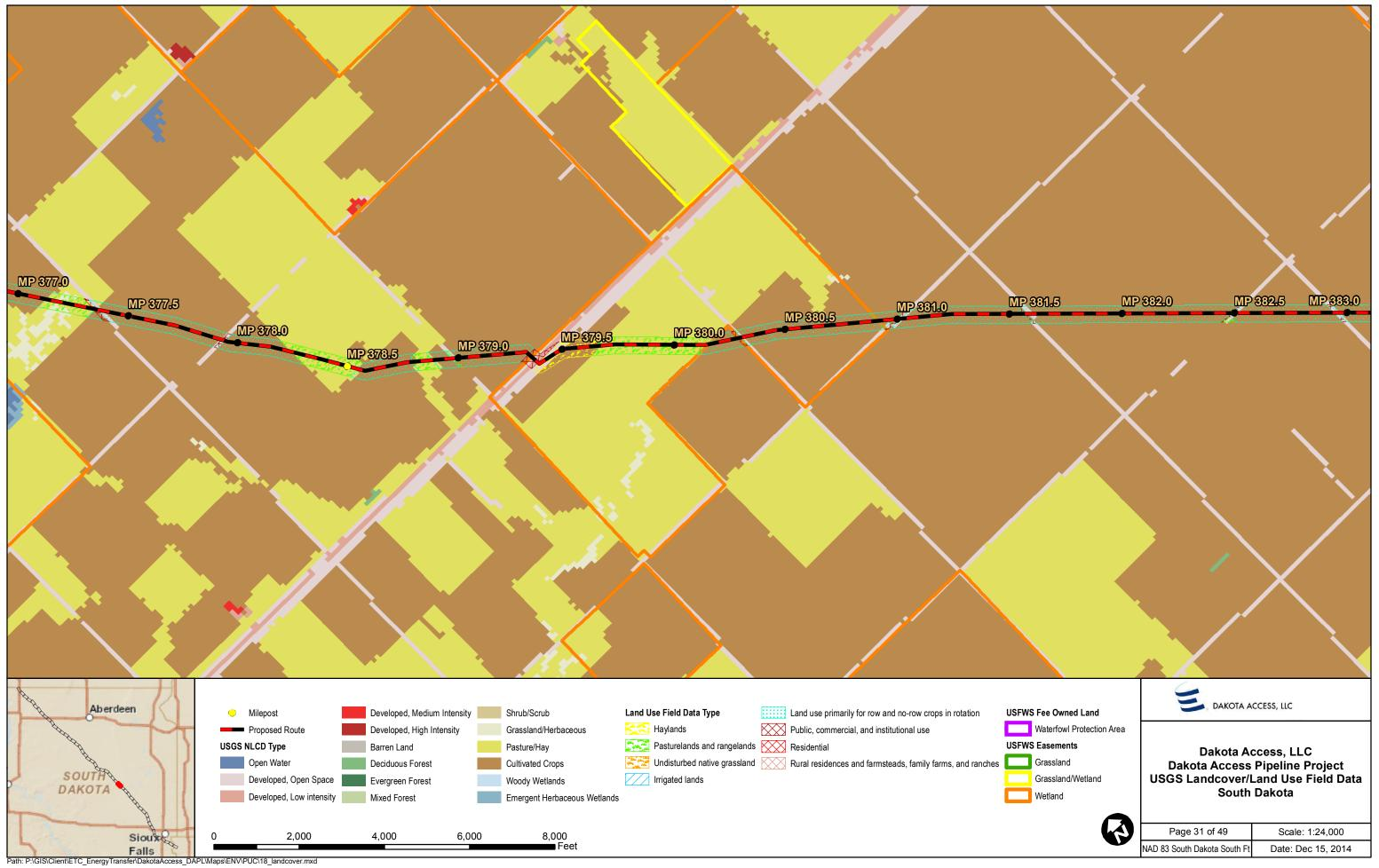


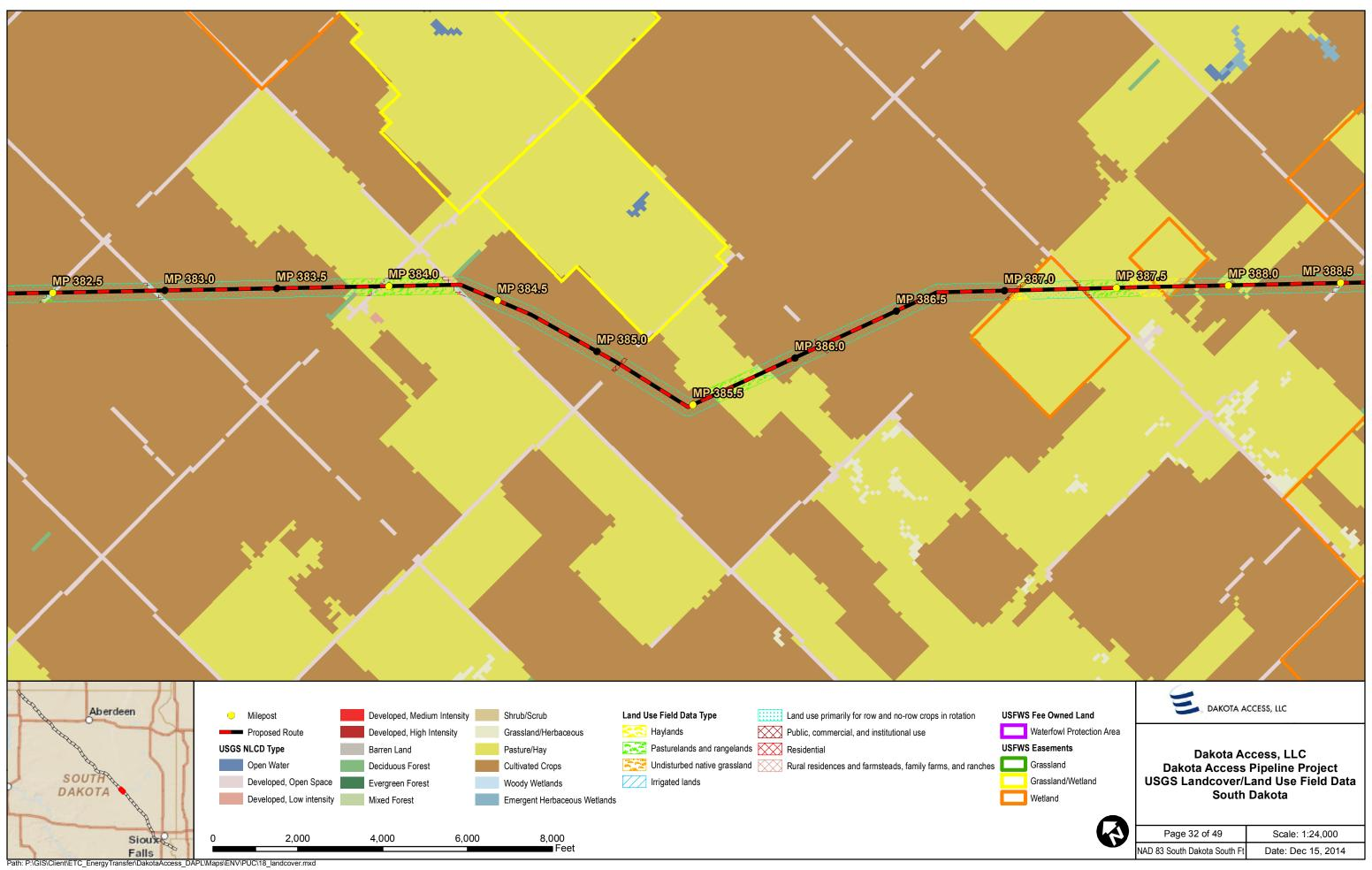


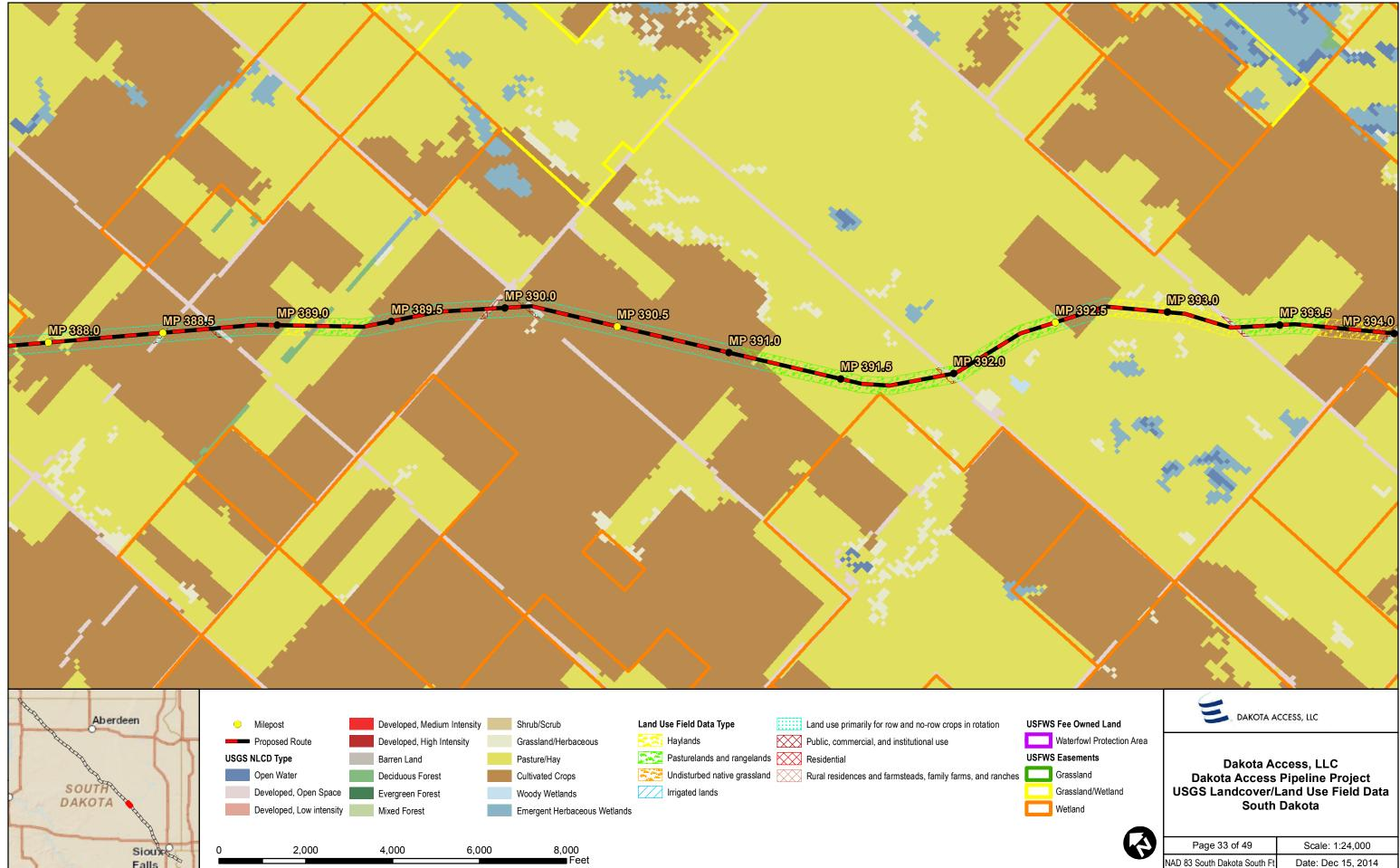






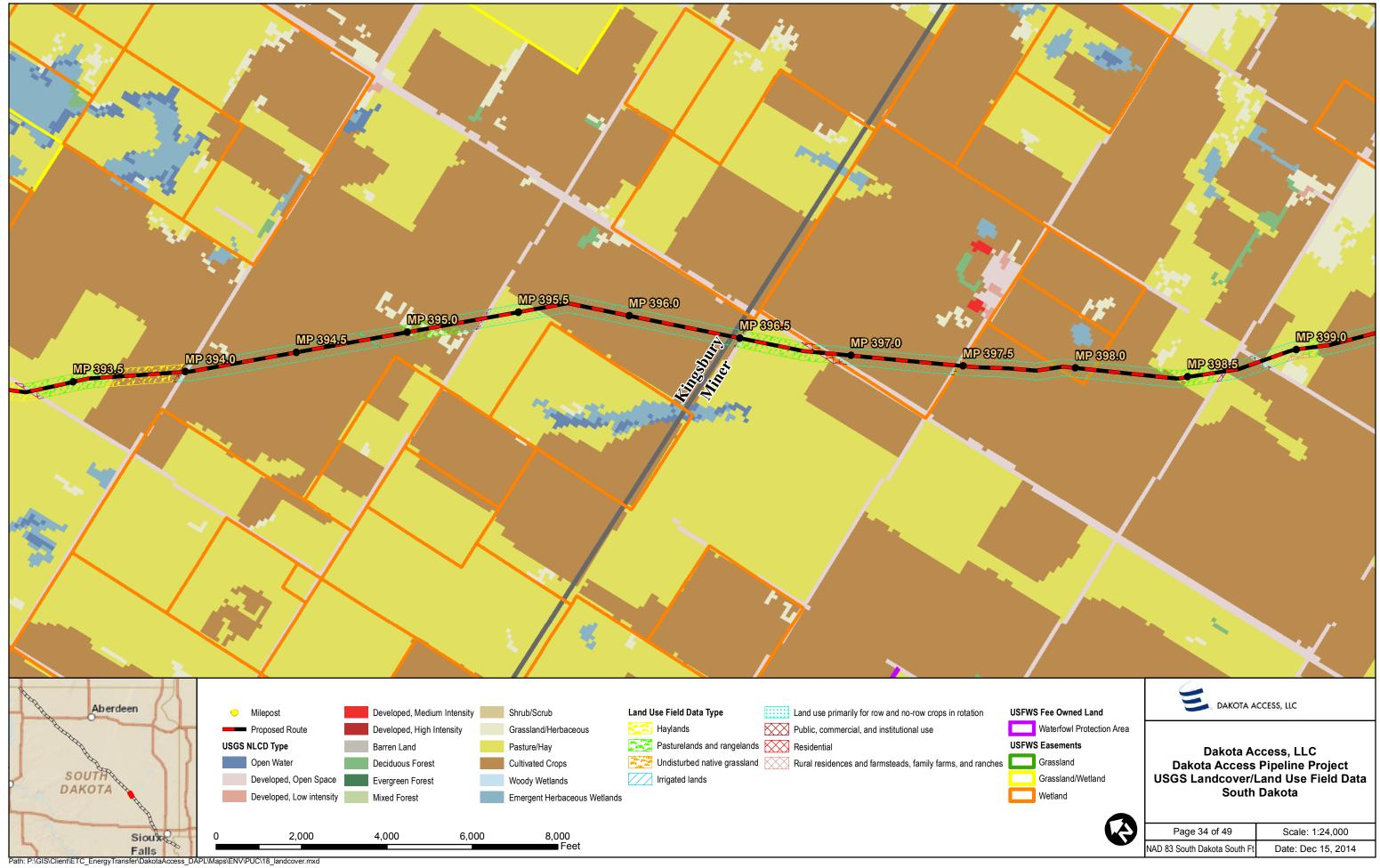


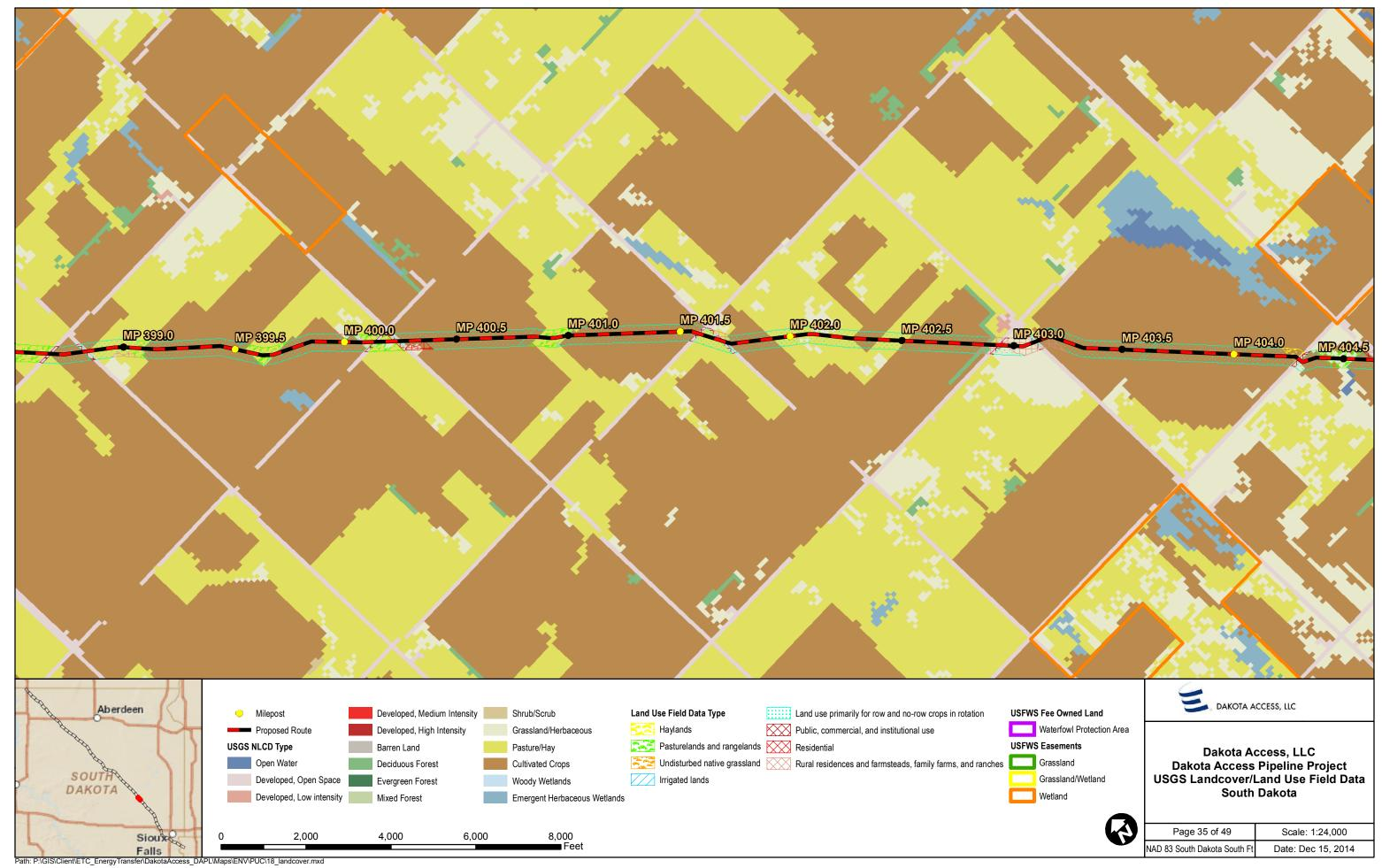


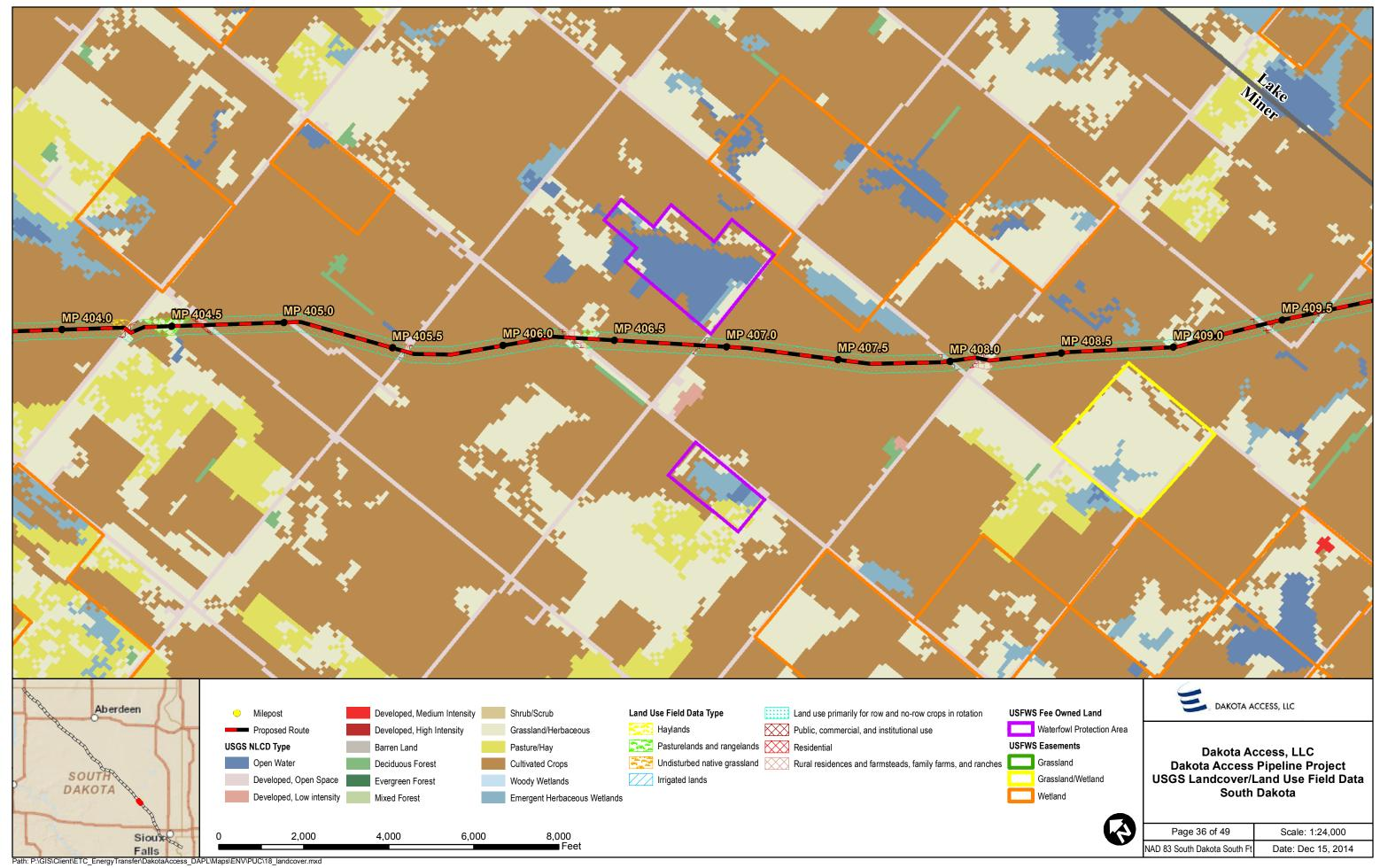


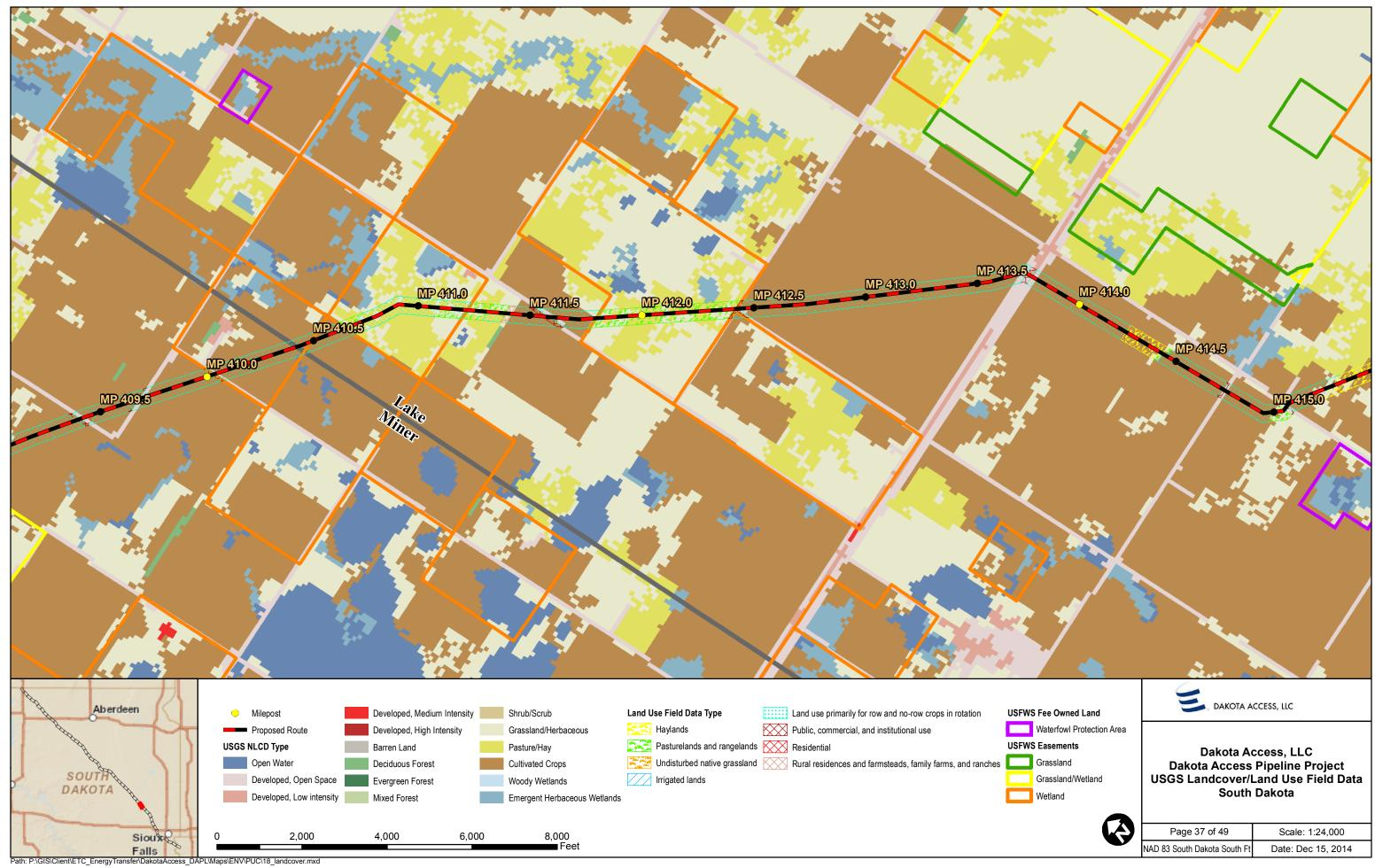
Path: P:\GIS\Client\ETC_EnergyTransfer\DakotaAccess_DAPL\Maps\ENV\PUC\18_landcover.mxd

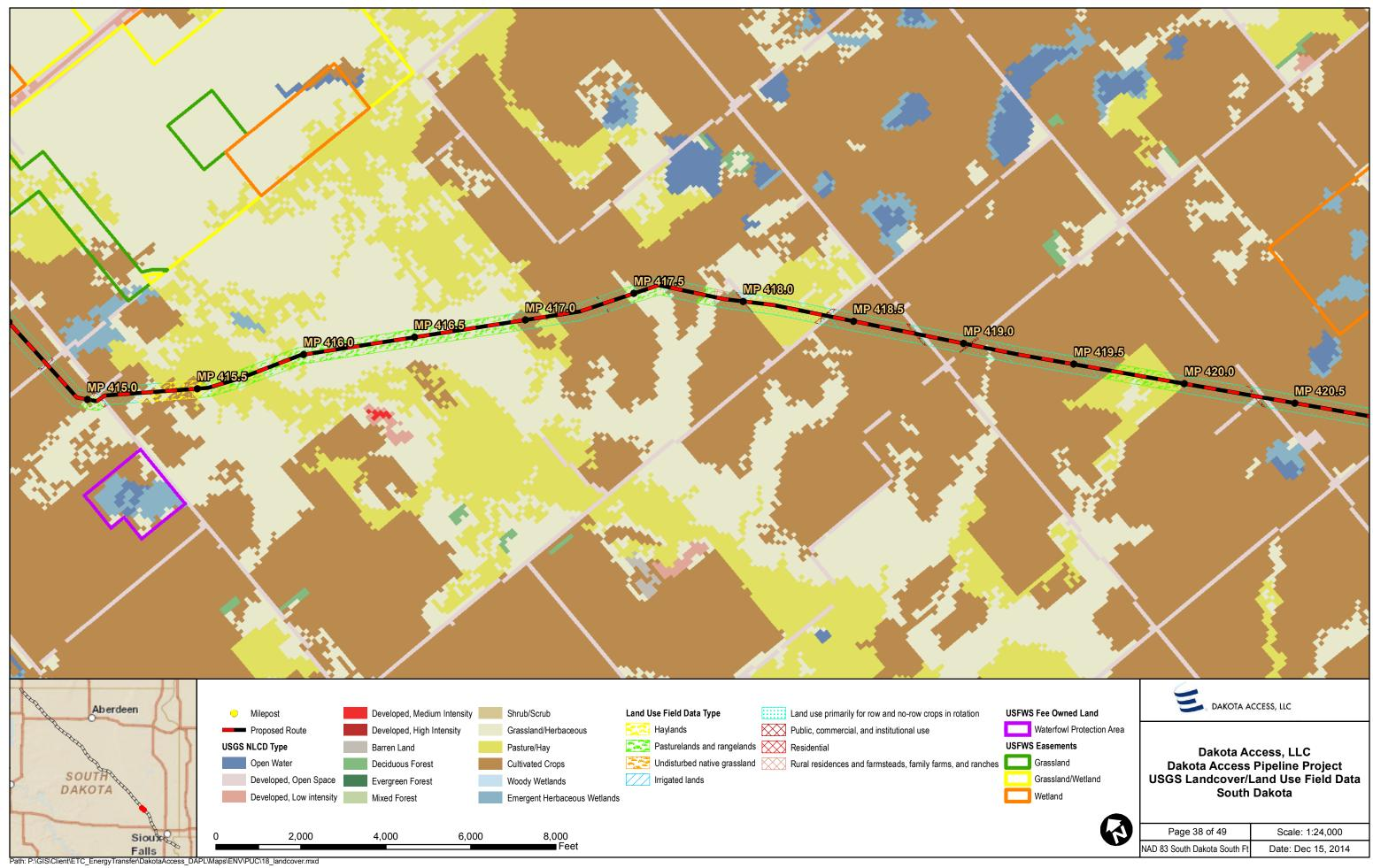
NAD 83 South Dakota South Ft

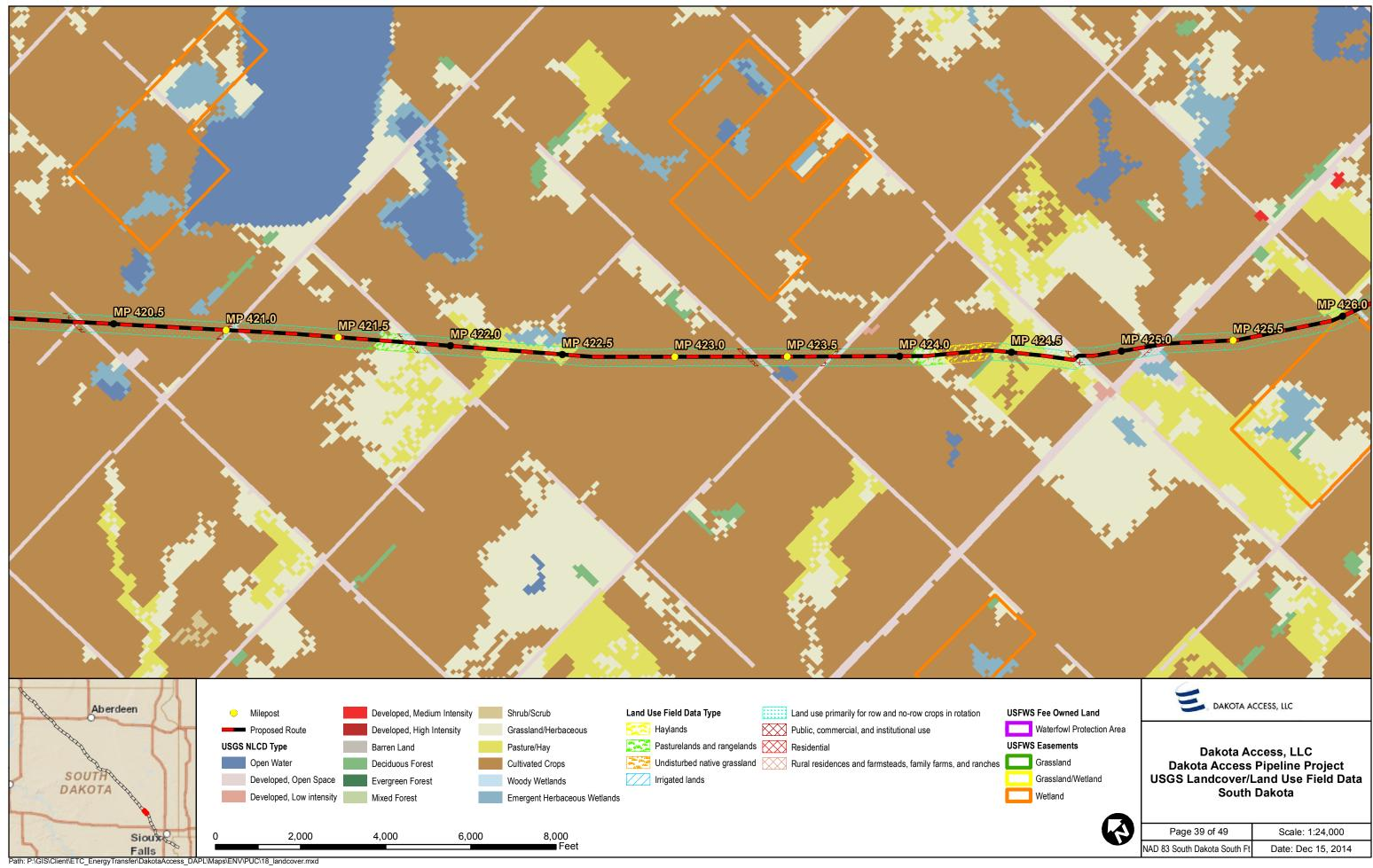


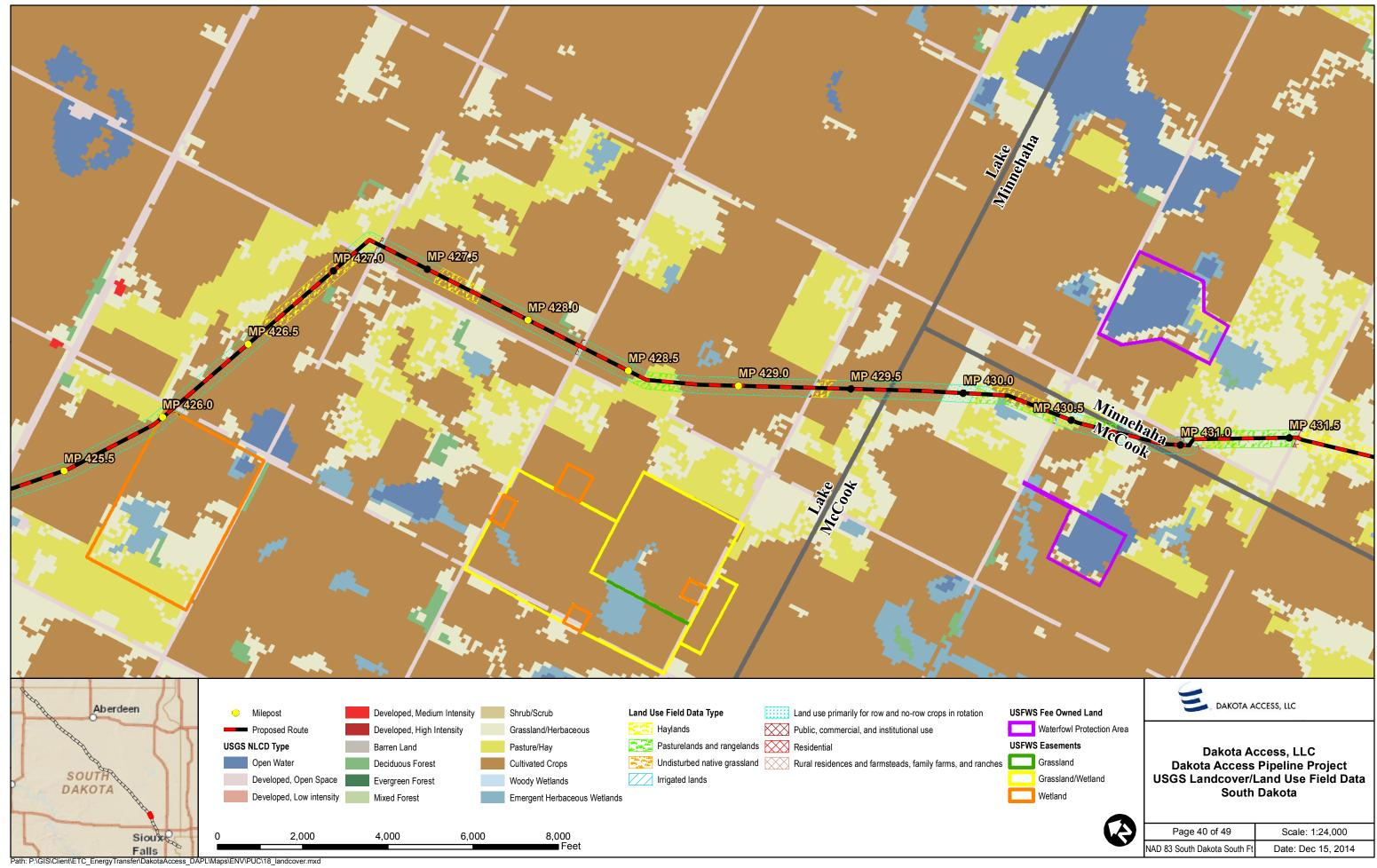




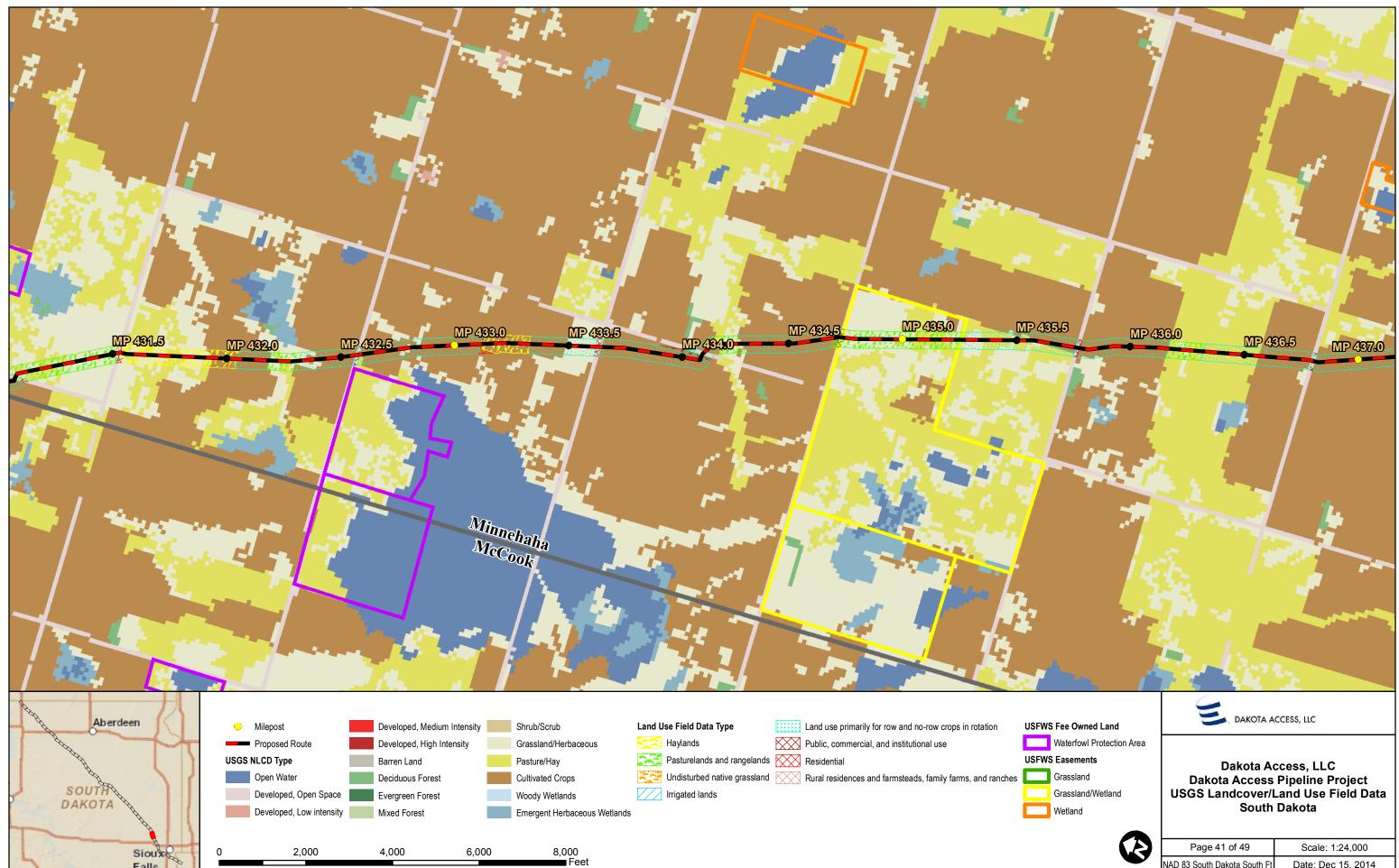








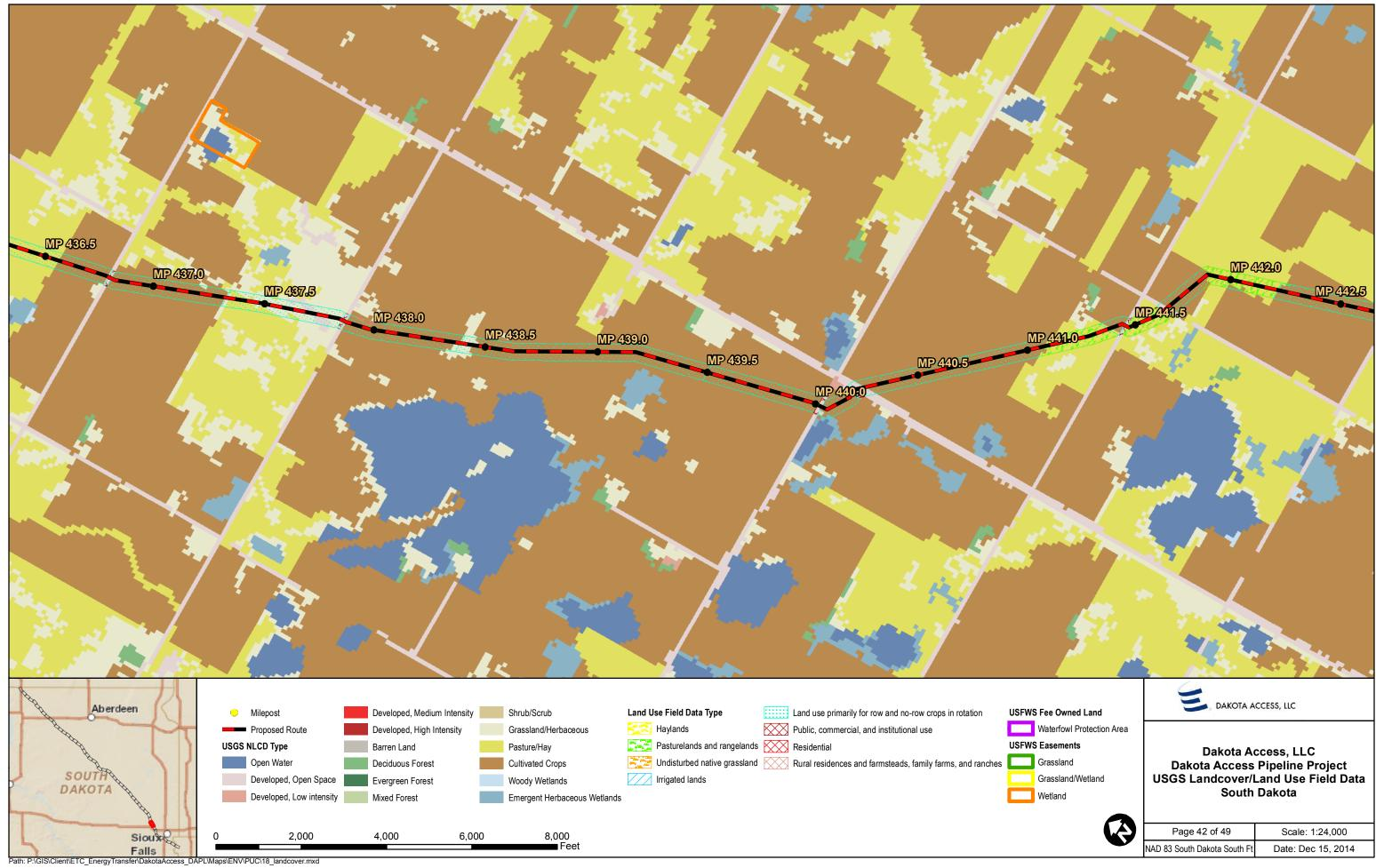
3	Page 40 of 49	Scale: 1:24,000
	NAD 83 South Dakota South Ft	Date: Dec 15, 2014



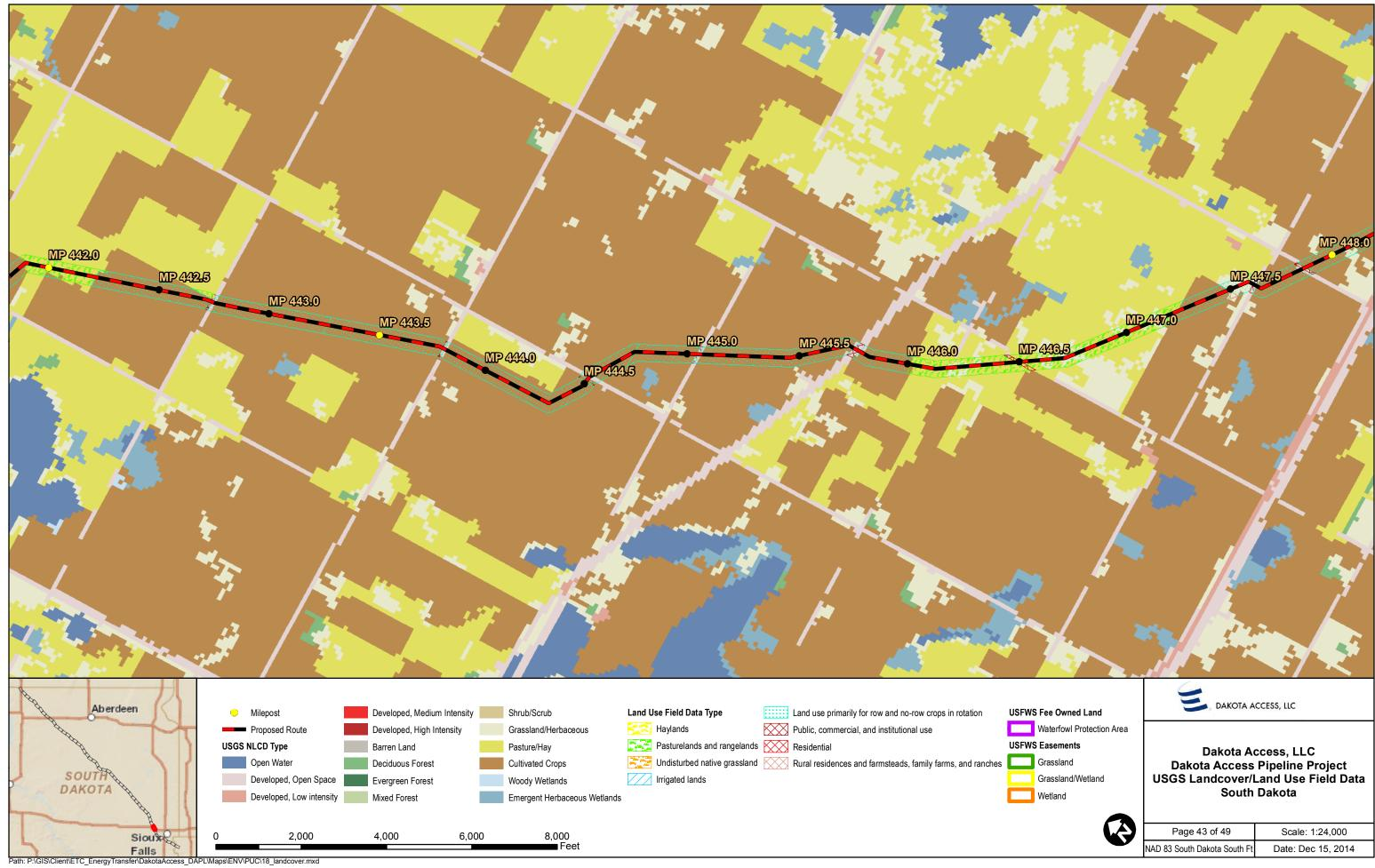
 Falls

 Path: P:\GIS\Client\ETC_EnergyTransfer\DakotaAccess_DAPL\Maps\ENV\PUC\18_landcover.mxd

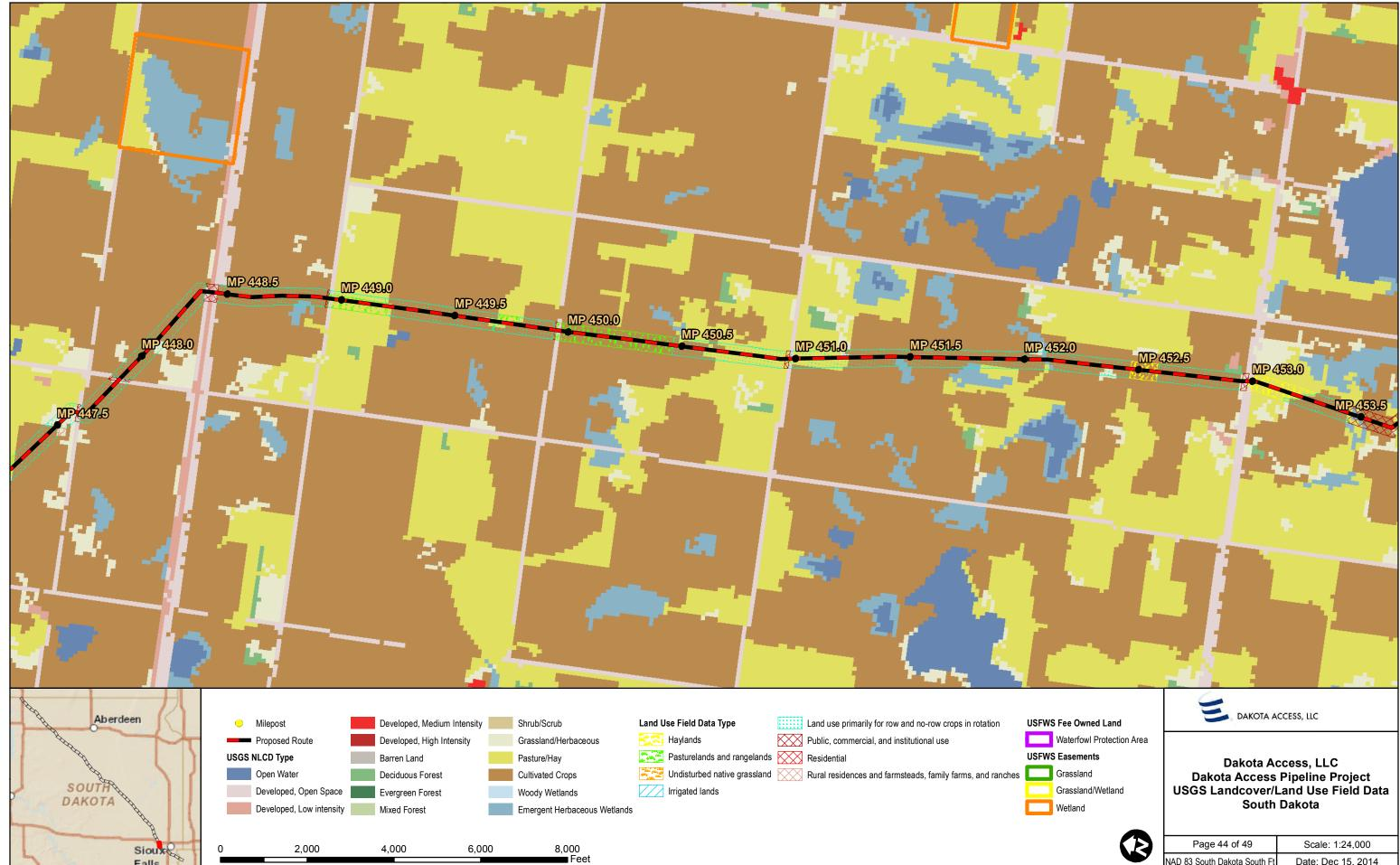
Page 41 of 49	Scale: 1:24,000
IAD 83 South Dakota South Ft	Date: Dec 15, 2014



Dama 40 of 40	
Page 42 of 49	Scale: 1:24,000
IAD 83 South Dakota South Ft	Date: Dec 15, 2014

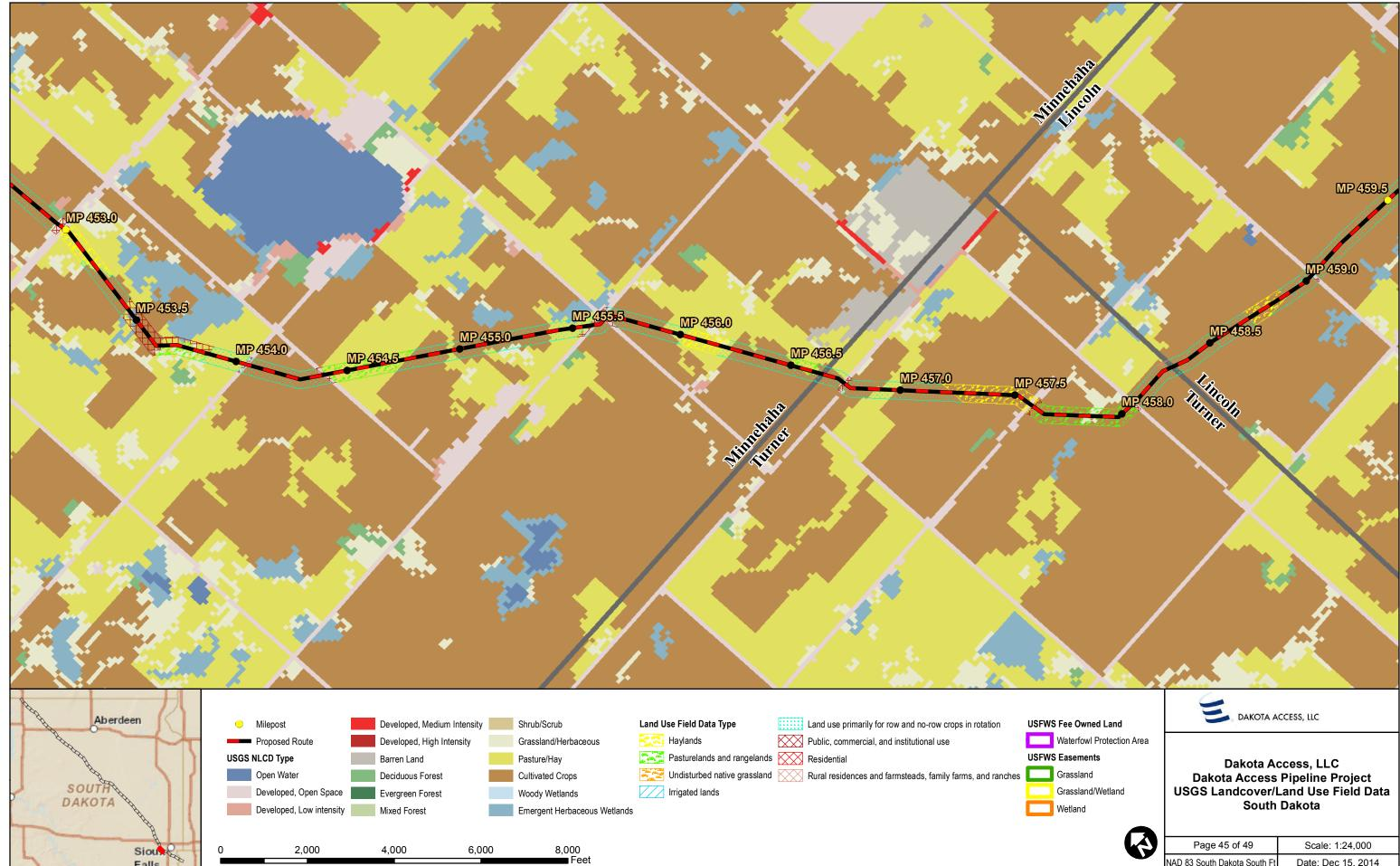


Page 43 of 49	Scale: 1:24,000
NAD 83 South Dakota South Ft	Date: Dec 15, 2014



Path: P:\GIS\Client\ETC_EnergyTransfer\DakotaAccess_DAPL\Maps\ENV\PUC\18_landcover.mxd

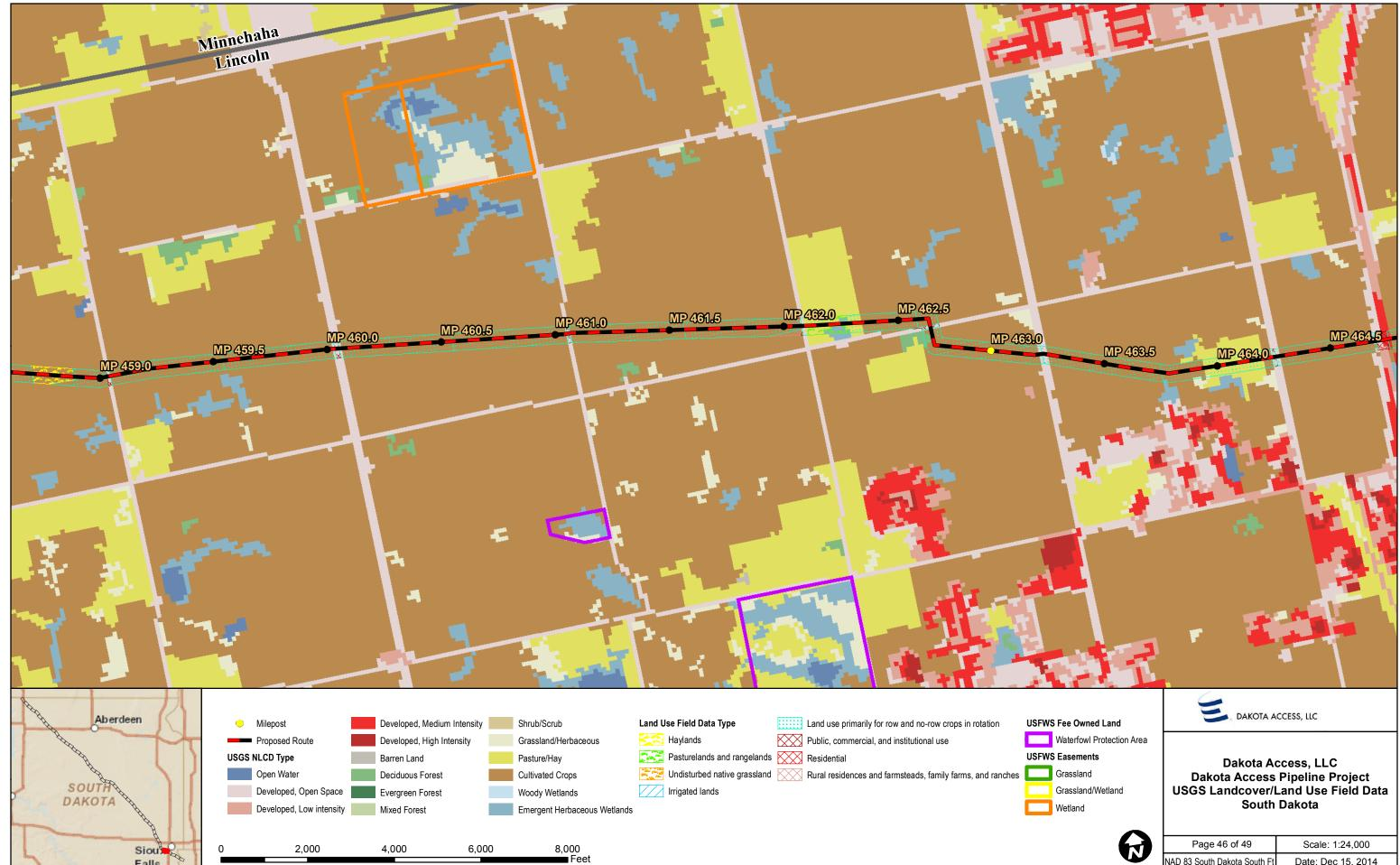
Page 44 of 49	Scale: 1:24,000
NAD 83 South Dakota South Ft	Date: Dec 15, 2014



Path: P:\GIS\Client\ETC_EnergyTransfer\DakotaAccess_DAPL\Maps\ENV\PUC\18_landcover.mxd

-

Page 45 of 49	Scale: 1:24,000
D 83 South Dakota South Ft	Date: Dec 15, 2014



 Falls

 Path: P:\GIS\Client\ETC_EnergyTransfer\DakotaAccess_DAPL\Maps\ENV\PUC\18_landcover.mxd

Page 46 of 49	Scale: 1:24,000
IAD 83 South Dakota South Ft	Date: Dec 15, 2014

