Exhibit A ~ 5000~

Pictures: Taken on November 07, 2014

Mike and Sue Sibson Property 23782 426th Ave Howard SD 57349

Miner County ~ Roswell Township Legal ~ S1/2SW1/4 28-106-57 NW1/4SW1/4 33-106-57

Witness: Byron and Diana Steskal 707 E. 2nd St.
Stuart NE 68780

Terry and Cheri Frisch 47591 875th Rd Atkinson NE 68713

Mike and Sue Sibson 23782 426th Ave Howard SD 57349

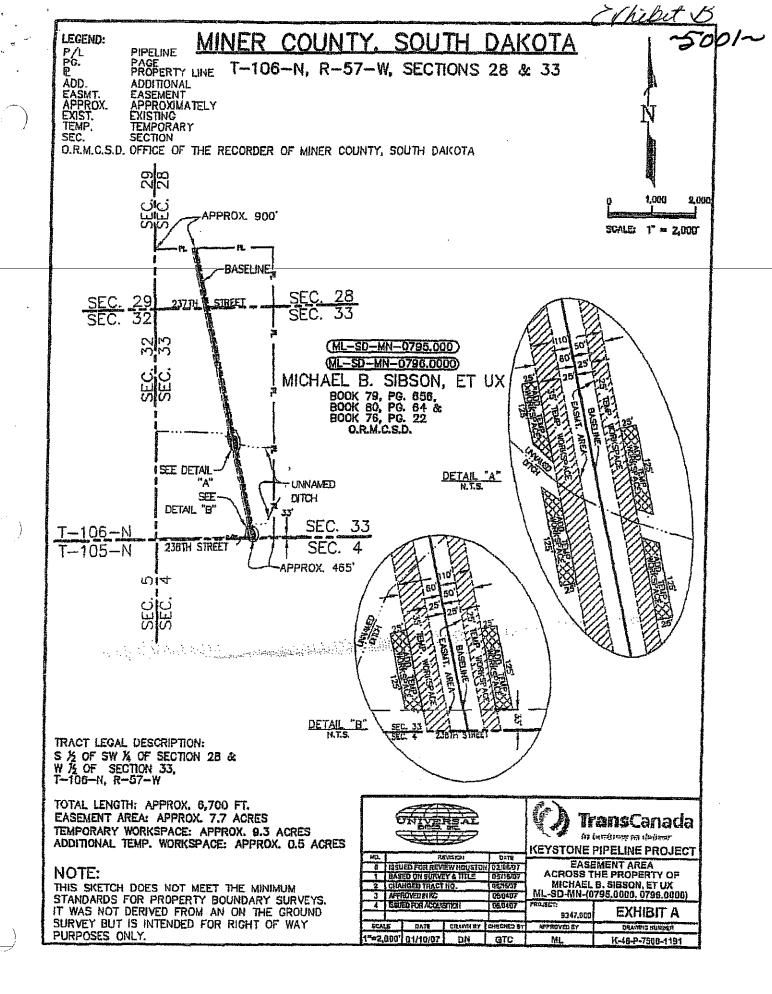


Exhibit C-1 -5002~





United States Department of Agriculture Farm Service Agency

Miner County

1:8,588

March 20, 2007

28-106N-57W

Exhibit C.Z





United States Department of Agriculture Farm Service Agency

Miner County

1:8,640

March 20, 2007

33-106N-57W

Exhibit-W ~5003~

STATE of SOUTH DAKOTA

COUNTY OF MINER

SUSAN SIBSON came and appeared before me, the undersigned Notary, the within named Susan Sibson who is a resident of Miner County, State of South Dakota and makes this her statement and general affidavit upon oath and affirmation of belief and personal knowledge that the following matters, facts and things set forth are true and correct to the best of her knowledge.

On November 7, 2014

Diana and Terry Steskal, Cheryl and Terry Frisch were at our farm. They walked the TransCanada Keystone pipeline easement area and took photos of our land. Mike and I were asked many reclamation questions.

DATED this the 19th day Feb 20 15.

Signature of Affiant

SWORN to subscribed before me, this _

6

1/ 20/5

NOTARY PUBLIC

My Commission Expires:

Exhibit-E ~ 5004~

Terry & Cheri Frisch 47591 9875th Road Atkinson, NE 68713

To whom to may concern,

This is our affidavit that on November 7, 2014, we along with Byron and Diana Steskal, 707 East 2nd Street, Stuart NE 68780 met with Mike and Sue Sibson, 23782 426th Ave, Howard SD 57349. We took pictures of their ROW property and visited about the reclamation of their ROW property from the construction of the Keystone I pipeline.

DATED this th	e <u>28th</u> day 20/5	<u> </u>
Juknow	C	Cheryl Fruit
		Signature of Affiants
SWORN to subscribed before me, this		
18 th	day	
Feb.	20/5	·
4		

NOTARY PUBLIC

My Commission Expires: 4 - 14 - 18



Reclamation Timeline by Sue Tiber

2009:

Grassland team determined native grass varieties

TC pipeline construction

9-30-09 Reclamation and seeding of native grass

2010: Easement area full of weeds not much grass growing. TC sprayed the easement area.

August 2011:

TC was back to do total reclamation on the mile and a quarter easement area.

The crew was here for about two weeks.

Native grass was once again reseeded (wrong seed mixture was planted in 2009)

ROW ridges were leveled off, the ground cracks –areas were deep ripped to fill voids and leveled.

The 2009 signed TC construction agreement -all rock was to be hauled away.

Michels Construction pushed and buried the rocks into the easement area during construction.

August 2011- 75 ton of rock was hauled off easement area.

September 25, 2012

TC is back again to do some more reclamation. The easement area by the county road is now dry enough to work on the land. Mowing, dirt work and native grass reseeding is in the plan. The 80 acres will be reseeded over top of the grass seed planted in 2011. There is little native grass growing in the easement area. The crop ground showed loss of crop again.

Reclamation Temeline Ly See Vibson Exhibit F2

August 28,2013

Frank Maddox and Eric Munz looked at easement area. The thickspike wheat grass is becoming more of a problem. Very little if any other native grass growing.

May 21 2014

Easement area sprayed with roundup and area mowed. Frank has had trouble trying to get rid of the thickspike wheat grass using spray. Area had to be sprayed twice.

August 19, 2014

Winds were 10-20 from the south. Sunny

Easement area replanted with native grass mixture-have a tag.

Exhibit \$ 1-31



Easement.
Easement
area et B
Eklebet Bokergrowth



Easement
Over
Tumbleweds
Tumbleweds
Twited Clumps
Twited Clumps
Theokspiked
of theokspiked
Wheat grass



#3

Easement



Easement area or the Left side of force.



±5 -0082

Tursted Clemps of thekspiked wheat grass .



#6 ~0080



+17 n086

Eastment area in Exhibit B



#8 0087 Enature graves



#9 ~0093

natur grasses

Easement area



#10 ~0090



#11

& Jasement area

Inature grasses



#12-0098

Varment Holder



the ground soil is at a higher hear over his are temperature over his are the pycline




#14 ~010f








Easement King south



#17 ~0113

Standing on Detail B" easement area Cooking north



#18 ~0116



#19 20126

Easement area in EVhilet B

Easement area between the fences, native grass on the autside of fonce.



#20 ~0128



#21 ~0129

Twisted Clumps of thickspited wheat grass -Levestock will not eat.



H22 ~0131



+123 ~013H - Matrile grass

Easementarea

gradule



#24 ~014D

lasement & area




20144

Wollands ~ Detail "B" easement area ~ Exhibit B. Picture taken Standing on 238th St. ~ Isoffing north




Wellands on the southside of 238th St.




#27 ~0149 Detail "B" eastment B. Whit. area in posth of 238 45th. Wetlands posth of 23845th.

culvert

#28 ~0150 Wetlander Jauth side sauth side start.





Easement area Southside of 23843 St.

029262



H30 ~0165

Bump Station north of Subsin property



+31 ~0172

Easement area on the north side of Tump Station

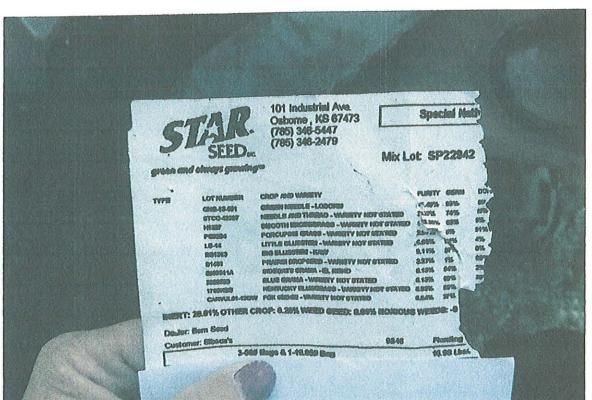
Exhibit H (5007) ~ Addition to Sue Sibson's Timeline

In July 2015, Sarah Metcalf, Liaison Officer toured the ROW of the Sibson property ~ to monitor grassland reclamation. Sibson's stated they were very upset and fearful that they will never get their ROW reclaimed. Pictures were taken and contact report was filed with Keystone. At that time, Sarah did not make an official report to PUC, although she did discuss her visit.

029264

Exhibit I (5008) ~ Pictures (1-12) taken by S. Metcalf		
1). #4944	7). #4875	
2). #4886	8). #4870	
3). #4868	9). #4934	
4). #4888	10). #4935	
5). #4894	11). #4928	
6). #4895	12). #4930	

July 2015



#4944



July 2015








~ CJuly 2015 ~

#4928





Auly 2015







July 2015

#4894









