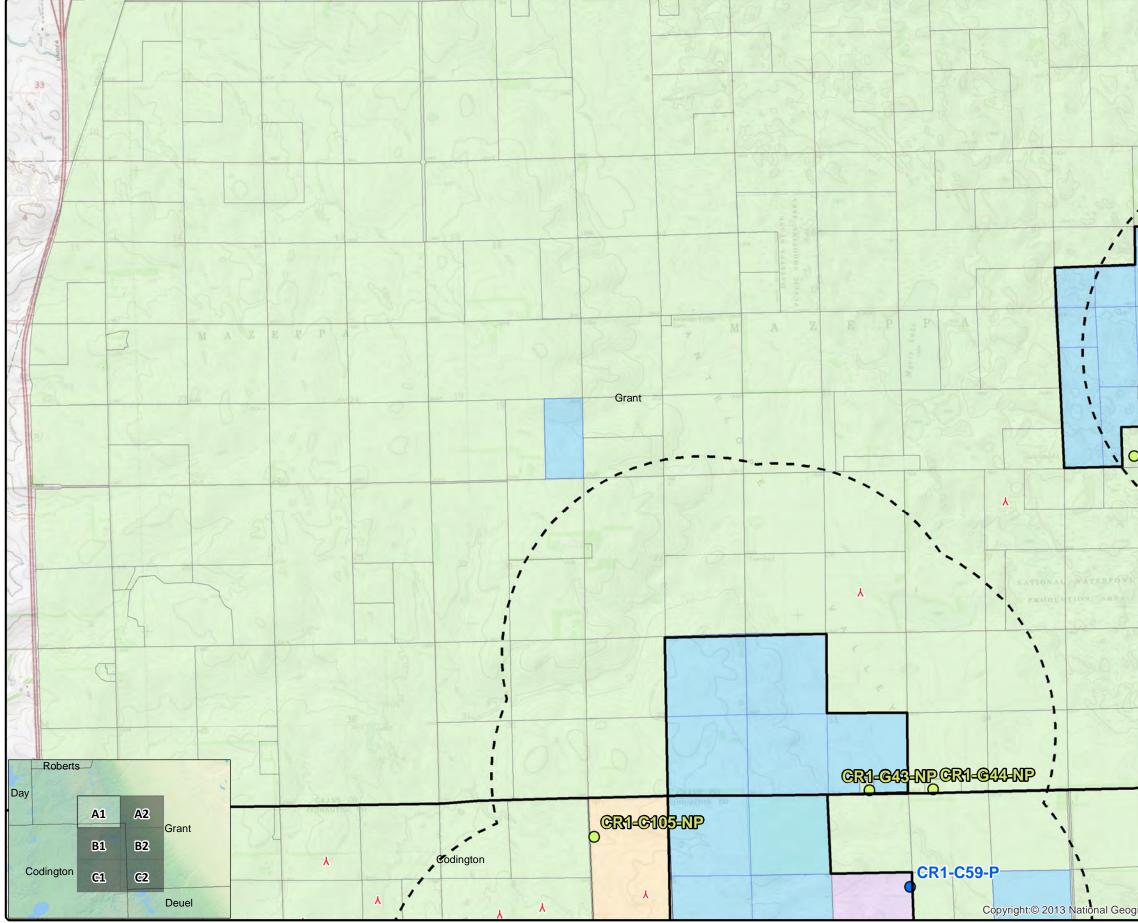


0 0.75 1.5 3 Mile

Neither EAPC nor any person acting on their behalf: (a) makes any warranty, express or implied, with respect to the use of any information disclosed on this drawing; or (b) assumes any liability with respect to the use of any information or methods disclosed on this drawing. Any recipient of this document, by their acceptance or use of this document, releases EAPC, its parent corporations and its affiliates, from any liability for direct, indirect, consequential, or special loss or damage whether arising in contract, warranty, express or implied, tort or otherwise, and irrespective of fault, negligence, and strict liability. The responsibilities for the applications and use of the material contained in this document remain solely with the client.

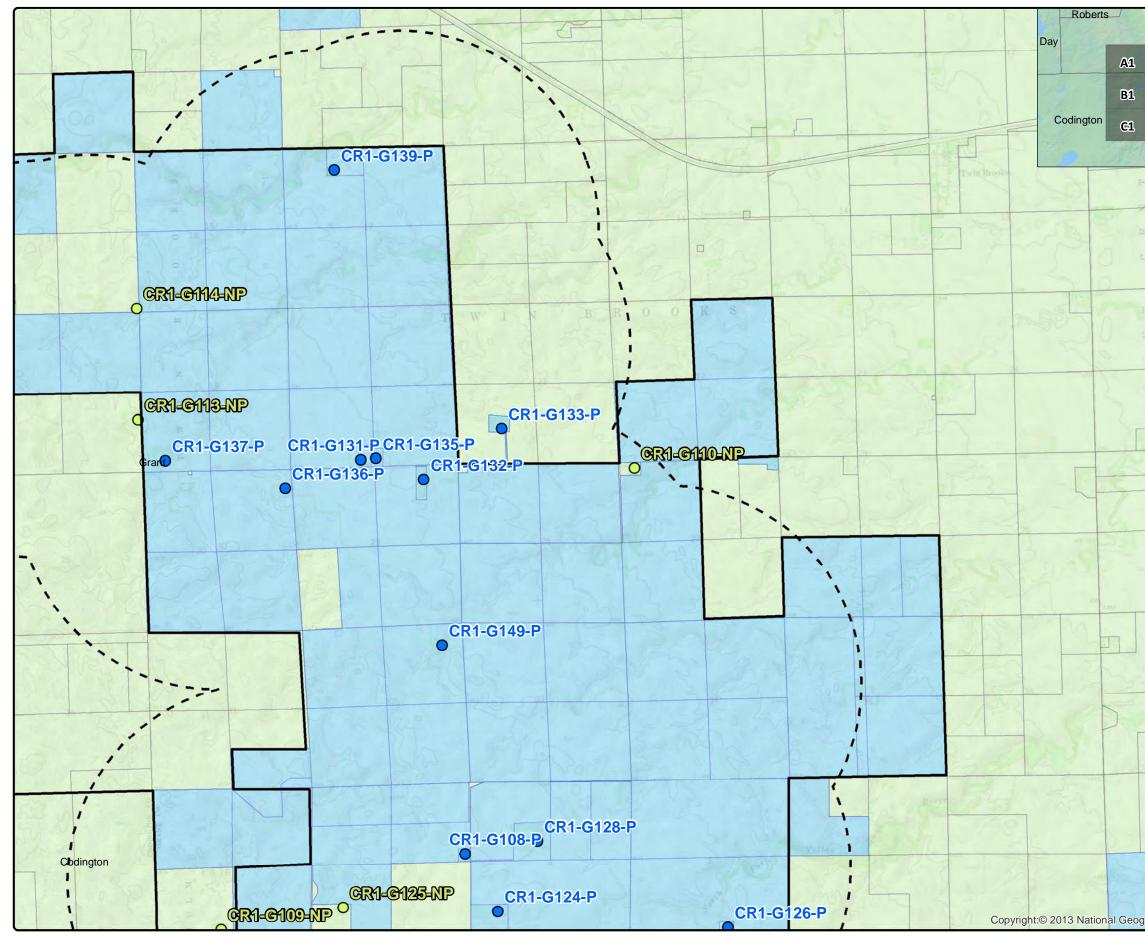
RANT CENT	www.eapc.net 701.775.3	000	
	Crowned Ridge Wind Farm Current Array with Proposed		
a state	Turbine Drops and I	vioves	
1 1 1	SWCA Environmental Cons	sultants	
E AT	Project Description		
	Wind turbine layout with occupied structures within 2 km.		
	Proposed turbine drops and moves.		
	Location: Watertown, SD		
	Project #: 20174431		
ь	Issue Dates		
Carlos and	1 Original	2019.06.08	
	# Description	Date	
	Drawn By: AS Checked	By: JH	
	Legend		
	K Dropped Turbines		
Cattory	K Moved Turbines		
5 FSA	 人 Crowned Ridge II Wind ∃ 人 Dakota Range Wind Turl 		
The second	 2 km Turbine Buffer County Lines 		
-	CR1 Project Boundary		
EORG	Non Participants		
2	Participants Non-Participating Codington	n Parcels	
Co Let 14	Participating Codington Parcels		
Ange group of	Participating Parcels Pending Parcels		
	Non-Participating Parcels		
>			
GIORO			
	COPYRIGHT: All maps, plans, specifications, computer files field data, notes and other documents and instruments prepared by EAPC as instrument of service shall remain the property of EAPC. EAPC shall retain all common law, statutory and other reserved rights, including the copyright thereto.		
phic Society, i-cubed			



Neither EAPC nor any person acting on their behalf: (a) makes any warranty, express or implied, with respect to the use of any information disclosed on this drawing; or (b) assumes any liability with respect to the use of any information or methods disclosed on this drawing. Any recipient of this document, by their acceptance or use of this document, releases EAPC, its parent corporations and its affiliates, from any liability for direct, indirect, consequential, or special loss or damage whether arising in contract, warranty, express or implied, tort or otherwise, and irrespective of fault, negligence, and strict liability. The responsibilities for the applications and use of the material contained in this document remain solely with the client.

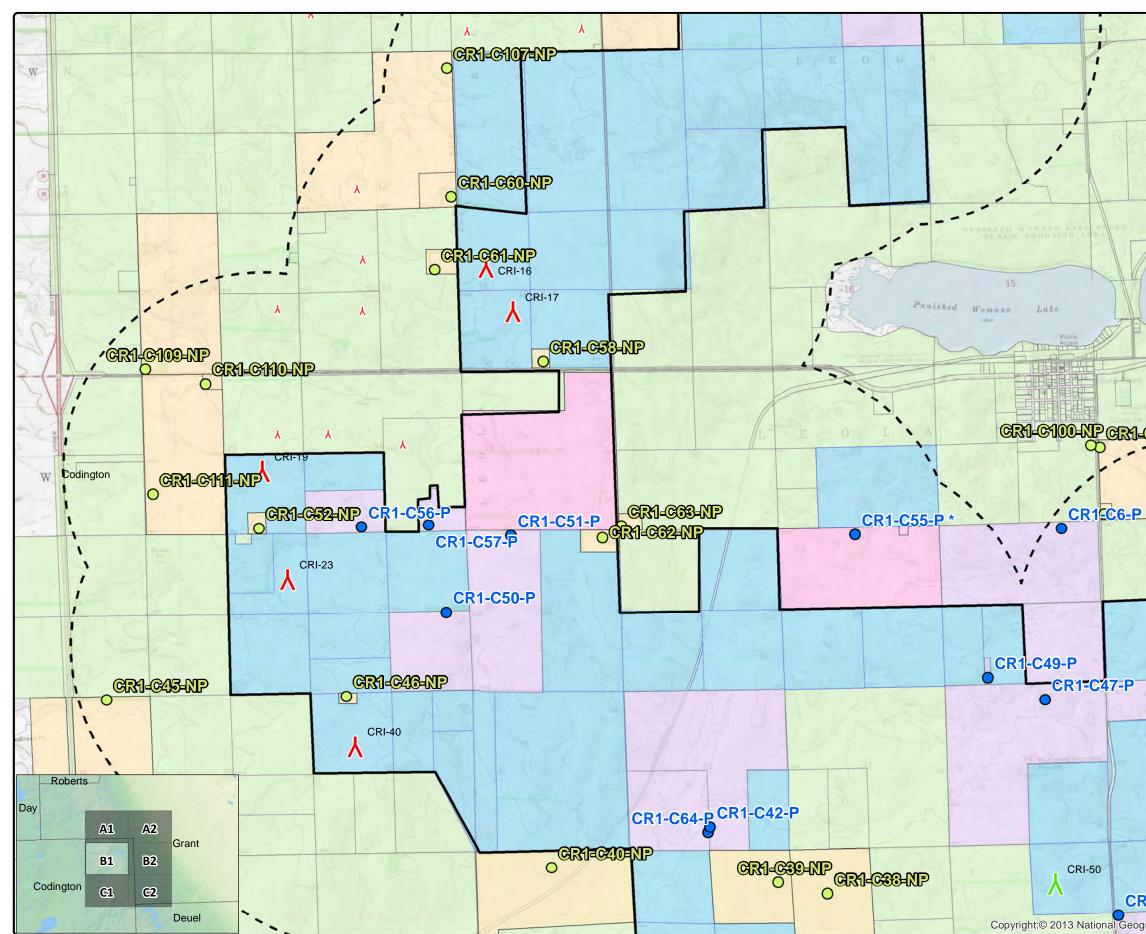
	WWW.eapc.net 701.775.3	ENERGY		
20140	Crowned Ridge Wind Farm Current Array with Proposed Turbine Drops and Moves			
	Client			
	SWCA Environmental Consultants			
	Project Description Wind turbine layout with occupied structures within 2 km.			
GR1-G115-NP CR1-G138-P	Proposed turbine drops and moves.			
1000	Location: Watertown, SD			
1. 3 G al 14	Project #: 20174431			
GR1-G117-NP	Issue Dates	r		
	1 Original	2019.06.08		
On L D	# Description Drawn By: AS Checked	Date		
		Бу. 511		
	Legend Image: Dropped Turbines Im			
raphic Society, i-cubed	COPYRIGHT: All maps, plans, specifications, computer files, field data, notes and other documents and instruments prepared by EAPC as instruments of service shall retain the property of EAPC. EAPC shall retain all common law, statutory and other reserved rights, including the copyright thereto.			

Neither EAPC nor any person acting on their behalf: (a) makes any warranty, express or implied, with respect to the use of any information disclosed on this drawing; or (b) assumes any liability with respect to the use of any information or methods disclosed on this drawing. Any recipient of this document, by their acceptance or use of this document, releases EAPC, its parent corporations and its affiliates, from any liability for direct, indirect, consequential, or special loss or damage whether arising in contract, warranty, express or implied, tort or otherwise, and irrespective of fault, negligence, and strict liability. The responsibilities for the applications and use of the material contained in this document remain solely with the client.

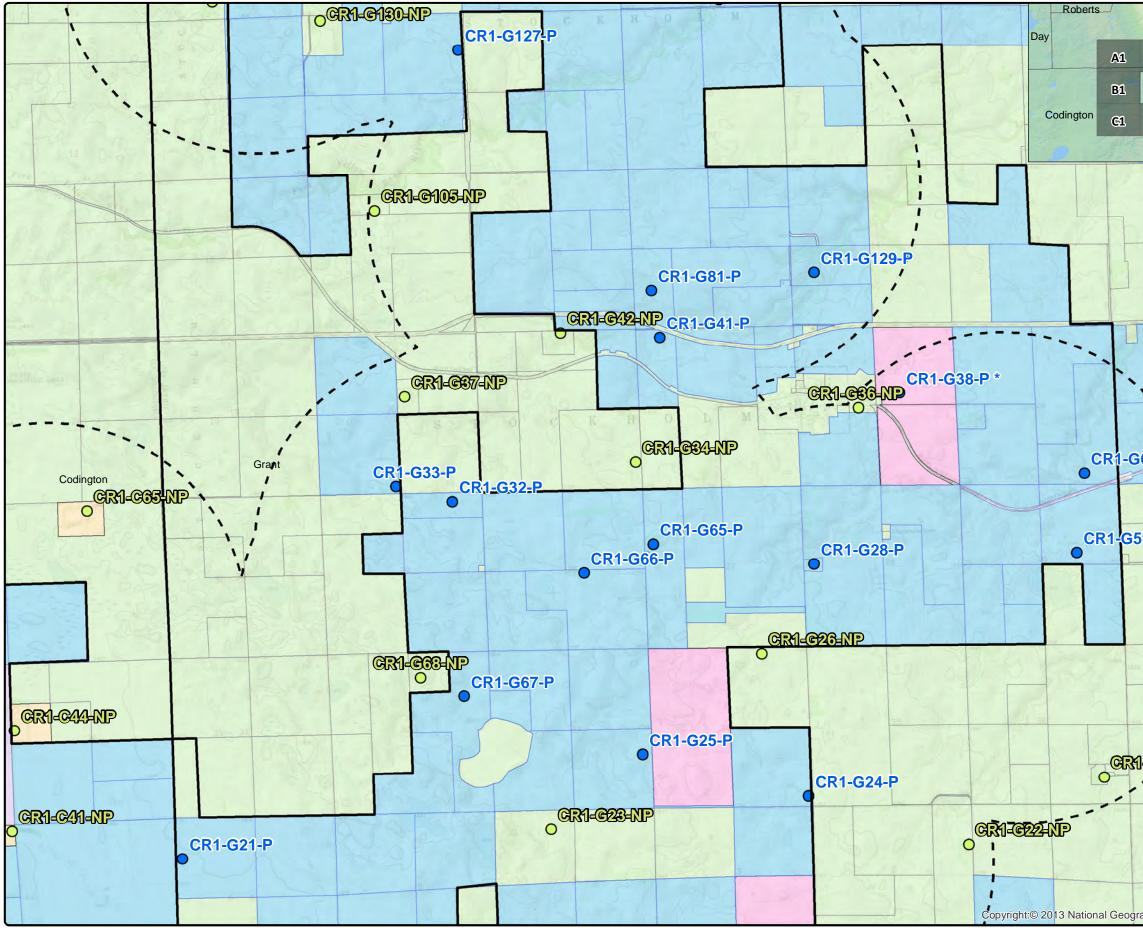


A2 Grant		PC	
B2			
C2	www.eapc.net 701.775.3000 Crowned Ridge Wind Farm		
Deuel	Current Array with Pr Turbine Drops and	oposed	
	Client		
10 18 11	SWCA Environmental Consultants		
	Project Description		
	Wind turbine layout with occupied structures within 2 km.		
- 14 -3	Proposed turbine drops and moves.		
z E			
S 10 9 100			
	Location: Watertown, SD		
	Project #: 20174431 Issue Dates		
_	1 Original	2019.06.08	
	# Description	Date	
and and	Drawn By: AS Checked By: JH		
	Legend		
- <u>-</u>	K Dropped Turbines		
E.	人 Moved Turbines		
	Crowned Ridge II Wind Turbines		
	 人 Dakota Range Wind Tur ↓ 2 km Turbine Buffer 	bines	
31 31			
	CR1 Project Boundary		
	 Participants 		
2 - 2	Non-Participating Codington Parcels Participating Codington Parcels		
1	Participating Parcels		
10	Pending Parcels Non-Participating Parcels		
612			
3/			
6.2,	COPYRIGHT: All maps, plans, specifications, computer files	s, N	
A DA	field data, notes and other documents and instruments prepared by EAPC as instrument of service shall remain the property of EAPC.		
	EAPC shall retain all common law, statutory and other reserved rights, including the		
raphic Society, i-cubed	copyright thereto.	-	

Neither EAPC nor any person acting on their behalf: (a) makes any warranty, express or implied, with respect to the use of any information disclosed on this drawing; or (b) assumes any liability with respect to the use of any information or methods disclosed on this drawing. Any recipient of this document, by their acceptance or use of this document, releases EAPC, its parent corporations and its affiliates, from any liability for direct, indirect, consequential, or special loss or damage whether arising in contract, warranty, express or implied, tort or otherwise, and irrespective of fault, negligence, and strict liability. The responsibilities for the applications and use of the material contained in this document remain solely with the client.

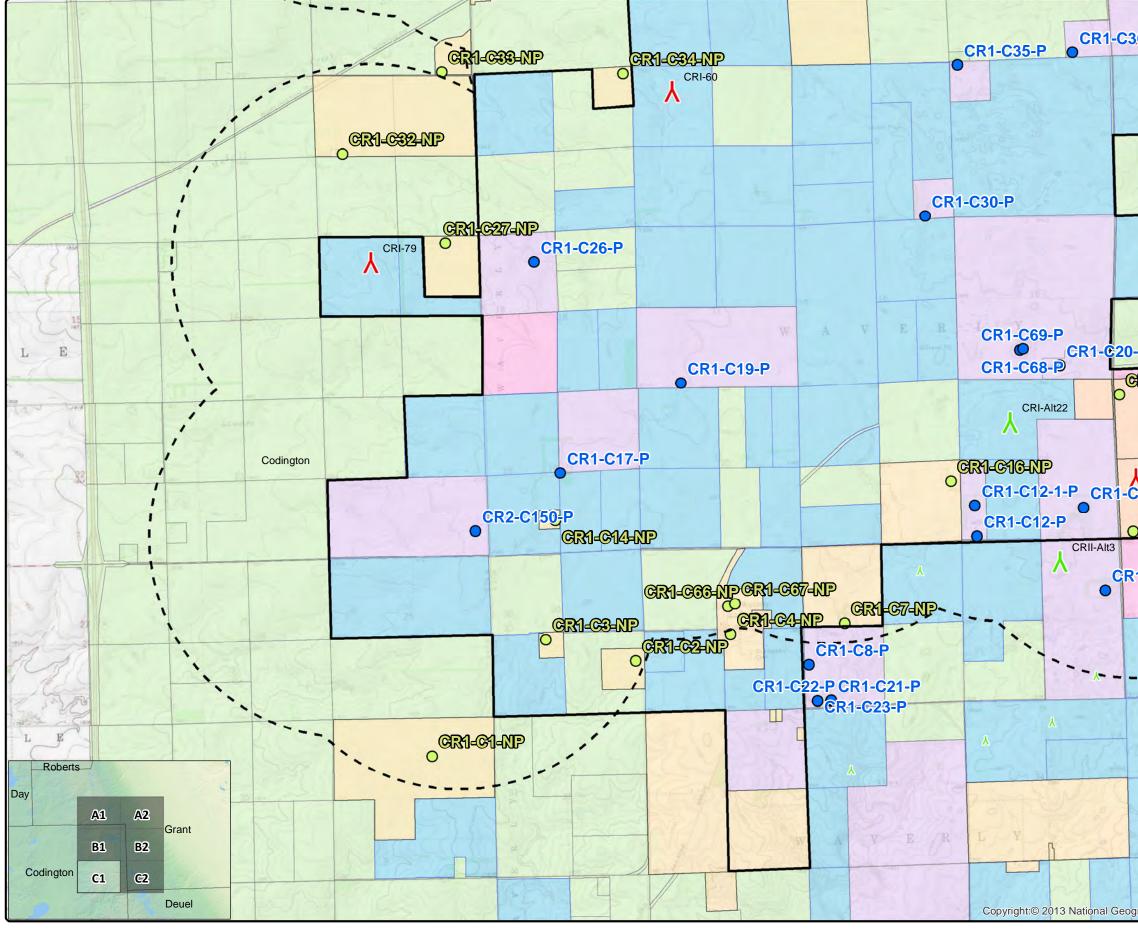


	WWW.eapc.net 701.775.3	ENERGY	
-10			
	Crowned Ridge Wind Farm Current Array with Proposed Turbine Drops and Moves		
5000	Client		
	SWCA Environmental Consultants		
7	Project Description		
	Wind turbine layout with occup	bied	
14	structures within 2 km.		
Round Lake	Proposed turbine drops and moves.		
Public Access			
and the second			
La rote			
	Location: Watertown, SD		
CFB-NP	Project #: 20174431		
	Issue Dates		
	1 Original	2019.06.08	
	# Description	Date	
and and and	Drawn By: AS Checked	ву: ЈН	
17 2 1 1	Legend		
Trails annother and	K Dropped Turbines		
10 01	K Crowned Ridge II Wind [™]	Furbines	
	↓ Dakota Range Wind Tur	bines	
CR1-C48-P	2 km Turbine Buffer		
•	County Lines		
and when a	CR1 Project Boundary O Non Participants		
	 Participants 		
- diam'rea	Non-Participating Codington Parcels		
1 17	Participating Codington Parcels Participating Parcels		
	Pending Parcels		
S S PON	Non-Participating Parcels		
CRI-49	COPYRIGHT:	N	
λ	All maps, plans, specifications, computer files field data, notes and other documents and instruments prepared by EAPC as instrument		
1-C37-P	of service shall remain the property of EAPC. EAPC shall retain all common law, statutory	⁻ W C	
raphic Society, i-cubed	and other reserved rights, including the		



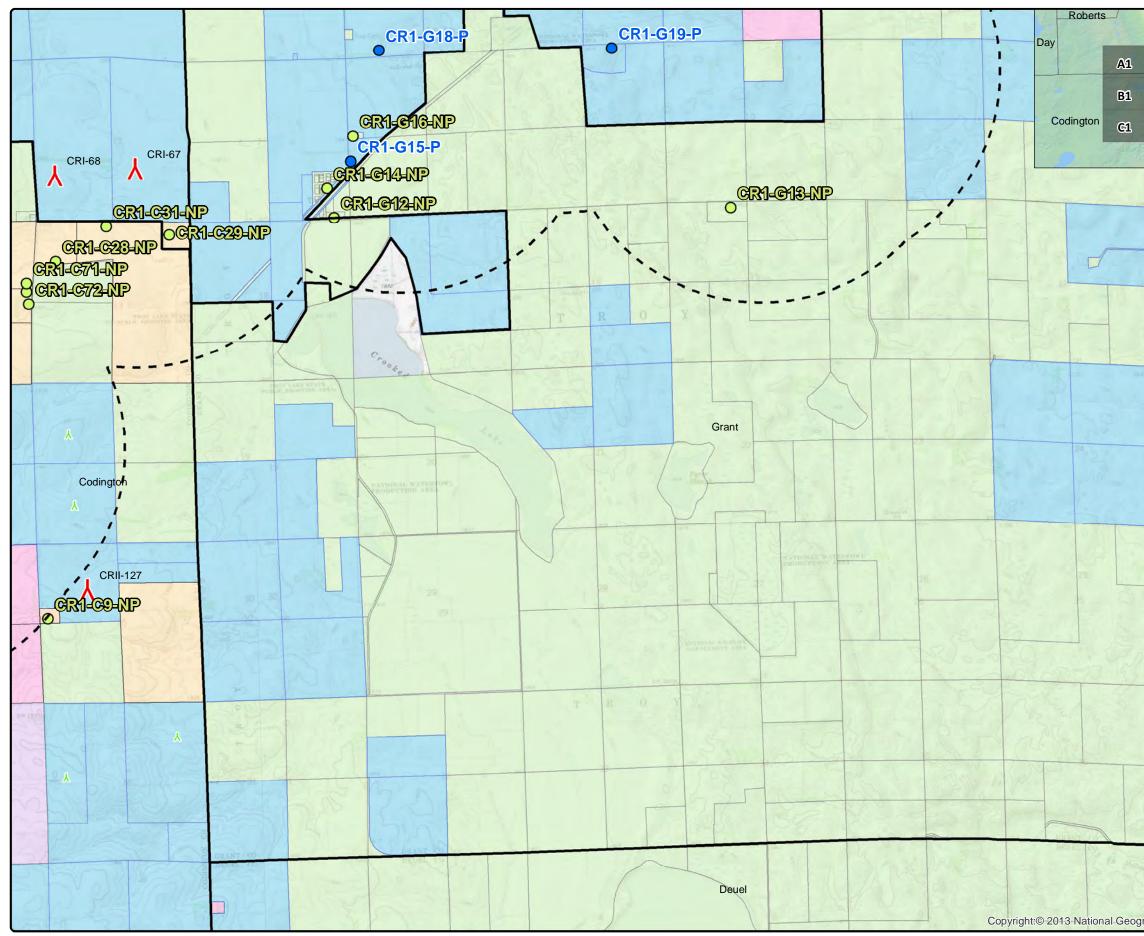
Neither EAPC nor any person acting on their behalf: (a) makes any warranty, express or implied, with respect to the use of any information disclosed on this drawing; or (b) assumes any liability with respect to the use of any information or methods disclosed on this drawing. Any recipient of this document, by their acceptance or use of this document, releases EAPC, its parent corporations and its affiliates, from any liability for direct, indirect, consequential, or special loss or damage whether arising in contract, warranty, express or implied, tort or otherwise, and irrespective of fault, negligence, and strict liability. The responsibilities for the applications and use of the material contained in this document remain solely with the client.

A2 Grant B2	WWW.eapc.net 701.775.3000		
C2 Deuel	Crowned Ridge Wind Farm Current Array with Proposed		
	Turbine Drops and Moves Client SWCA Environmental Consultants Project Description		
	Wind turbine layout with occupied structures within 2 km. Proposed turbine drops and moves.		
	Location: Watertown, SD Project #: 20174431 Issue Dates		
60-P	1Original2019.06.08#DescriptionDateDrawn By:ASChecked By:		
59-P GR1-C27-NP	Legend Image: Dropped Turbines Image: Dropped Turoped Turbines		
raphic Society, i-cubed	COPYRIGHT: All maps, plans, specifications, computer files, field data, notes and other documents and instruments prepared by EAPC as instruments of service shall remain the property of EAPC. EAPC shall retain all common law, statutory and other reserved rights, including the copyright thereto.		



Neither EAPC nor any person acting on their behalf: (a) makes any warranty, express or implied, with respect to the use of any information disclosed on this drawing; or (b) assumes any liability with respect to the use of any information or methods disclosed on this drawing. Any recipient of this document, by their acceptance or use of this document, releases EAPC, its parent corporations and its affiliates, from any liability for direct, indirect, consequential, or special loss or damage whether arising in contract, warranty, express or implied, tort or otherwise, and irrespective of fault, negligence, and strict liability. The responsibilities for the applications and use of the material contained in this document remain solely with the client.

CRI-57 6-P	人 CRI-56	WWW.eapc.net 701.775.3	ENERGY	
+		Crowned Ridge Wind Farm Current Array with Proposed		
	12	Turbine Drops and Client	VIOVES	
SY 1		SWCA Environmental Consultants		
42	Nº.	Project Description Wind turbine layout with occupied structures within 2 km.		
5	4	Proposed turbine drops and moves.		
P R1=C18		Location: Watertown, SD Project #: 20174431		
CR	-Alt20	Issue Dates		
CRI-Alt19	CRII-133	1 Original # Description	2019.06.08 Date	
	56.	Drawn By: AS Checked	By: JH	
ଜ <mark>ମ୍ମ</mark> -ତୀ 1-C10-P	CRII-129 RII-126	Dropped Turbines		
raphic Socie	ty, i-cubed	COPYRIGHT: All maps, plans, specifications, computer files, field data, notes and other documents and instruments prepared by EAPC as instruments of service shall remain the property of EAPC. EAPC shall retain all common law, statutory and other reserved rights, including the copyright thereto.		



Neither EAPC nor any person acting on their behalf: (a) makes any warranty, express or implied, with respect to the use of any information disclosed on this drawing; or (b) assumes any liability with respect to the use of any information or methods disclosed on this drawing. Any recipient of this document, by their acceptance or use of this document, releases EAPC, its parent corporations and its affiliates, from any liability for direct, indirect, consequential, or special loss or damage whether arising in contract, warranty, express or implied, tort or otherwise, and irrespective of fault, negligence, and strict liability. The responsibilities for the applications and use of the material contained in this document remain solely with the client.

A2 B2	Grant	20			ENERGY	
C2	Deuel	-	www.eapc.net 701.775.3000 Crowned Ridge Wind Farm Current Array with Proposed			
		_	Turbine Drops and Moves			
-	<	5	Client			
1000			SWCA Environmental Consultants			
	+4		Project Description			
<u> </u>			Wind turbine layo structures within 2		ied	
8 1	104	18	Proposed turbine		0.405	
3	0	and l		alops and m	0463.	
1	8	34				
	9					
		1	Location: Watertown, SD			
13-			Project #: 20174431			
127	-	9	Issue Dates			
172		13	1 Original		2019.06.08	
			# Description	-	Date	
		-	Drawn By: AS	Checked	By: JH	
J.J.			Legend			
-		30 30	K Dropped	I Turbines		
-		-	👗 Moved T	urbines		
				Ridge II Wind 1		
		-12		 Dakota Range Wind Turbines 2 km Turbine Buffer 		
		County Lines				
			CR1 Proje			
-	Participants					
		N-	Non-Participating Codington Parcels Participating Codington Parcels			
	55	181 3	Participating Parcels Pending Parcels			
65		14	Non-Participating Parcels			
Se		-				
		140	COPYRIGHT:			
aphic So	ociety. i-c	cubed	All maps, plans, specificati field data, notes and other instruments prepared by E of service shall remain the EAPC shall retain all comr and other reserved rights, copyright thereto.	documents and APC as instruments property of EAPC. non law, statutory		