

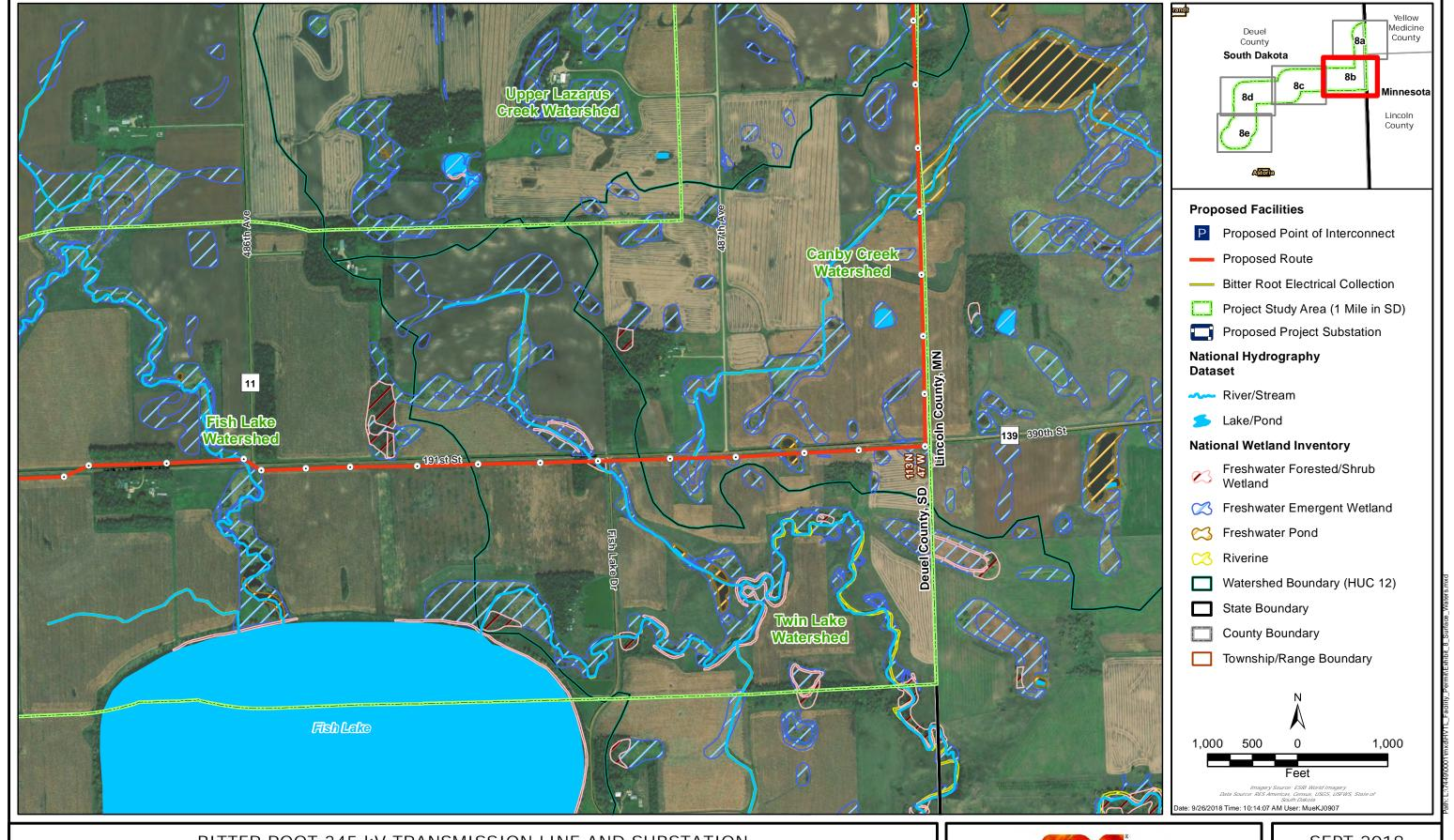
BITTER ROOT 345 kV TRANSMISSION LINE AND SUBSTATION

Detailed Map of Surface Waters and Wetlands



**SEPT 2018** 

Exhibit 8a



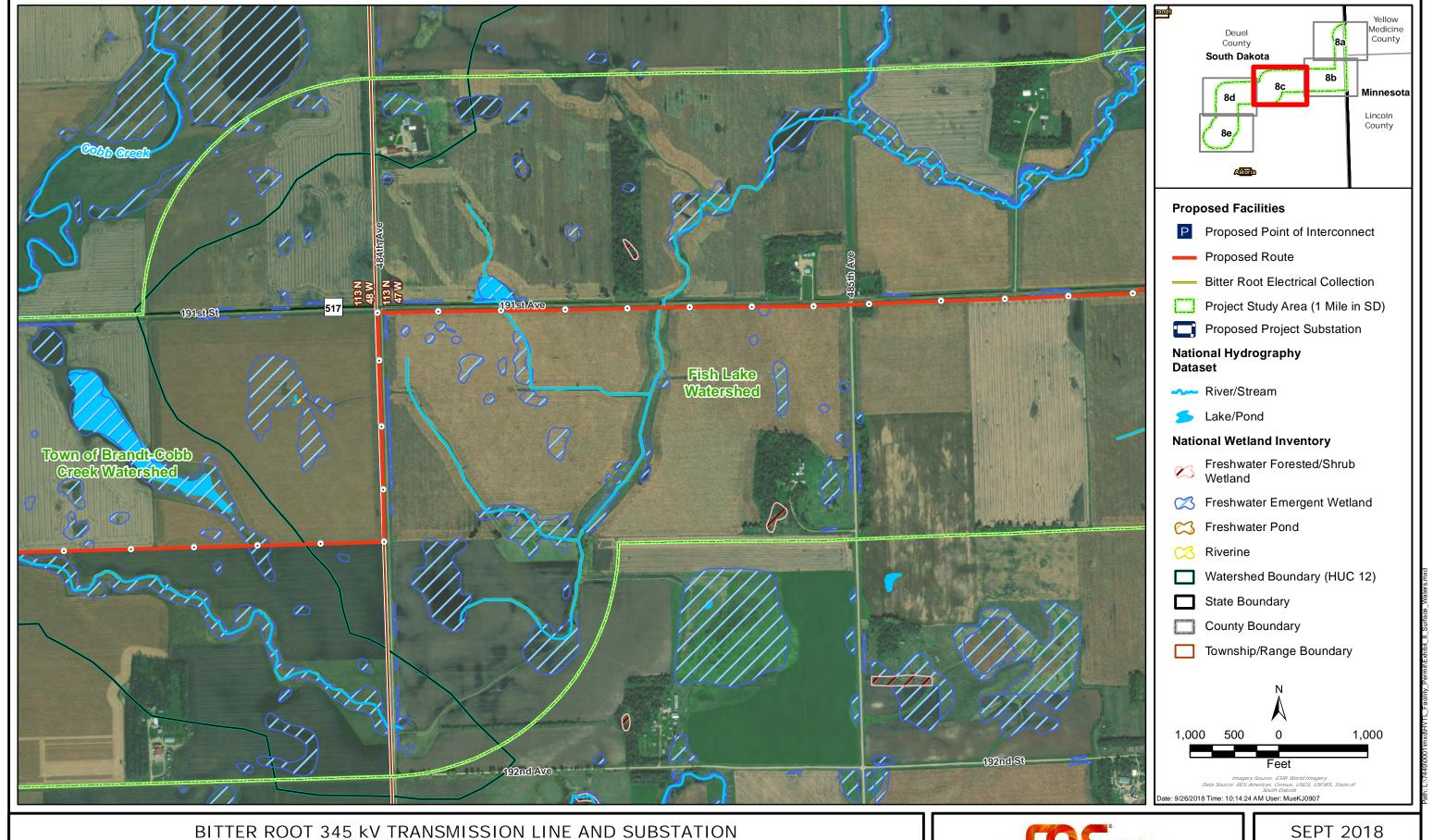
BITTER ROOT 345 kV TRANSMISSION LINE AND SUBSTATION

Detailed Map of Surface Waters and Wetlands



SEPT 2018

Exhibit 8b



**SEPT 2018** 

Exhibit 8c

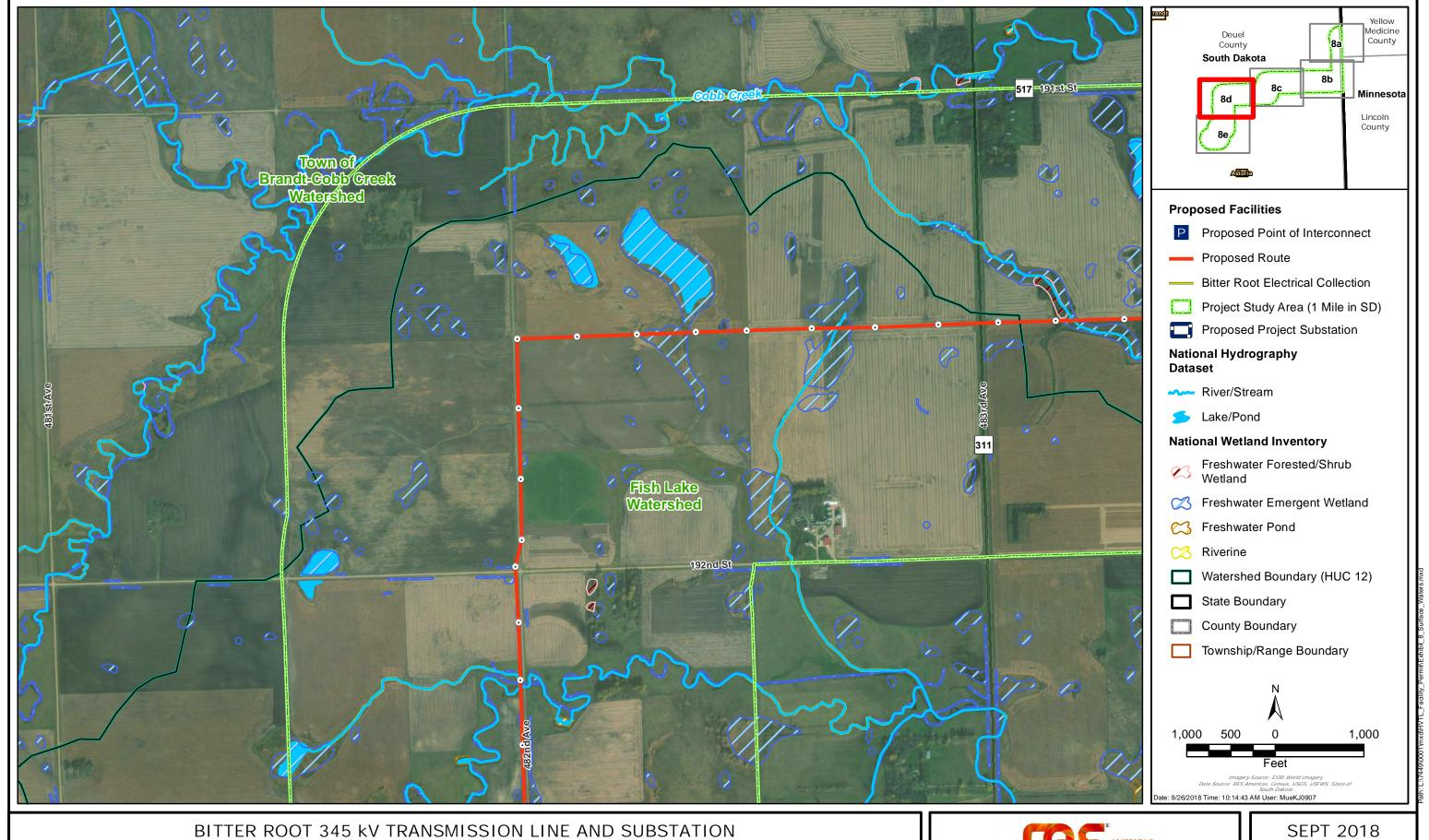
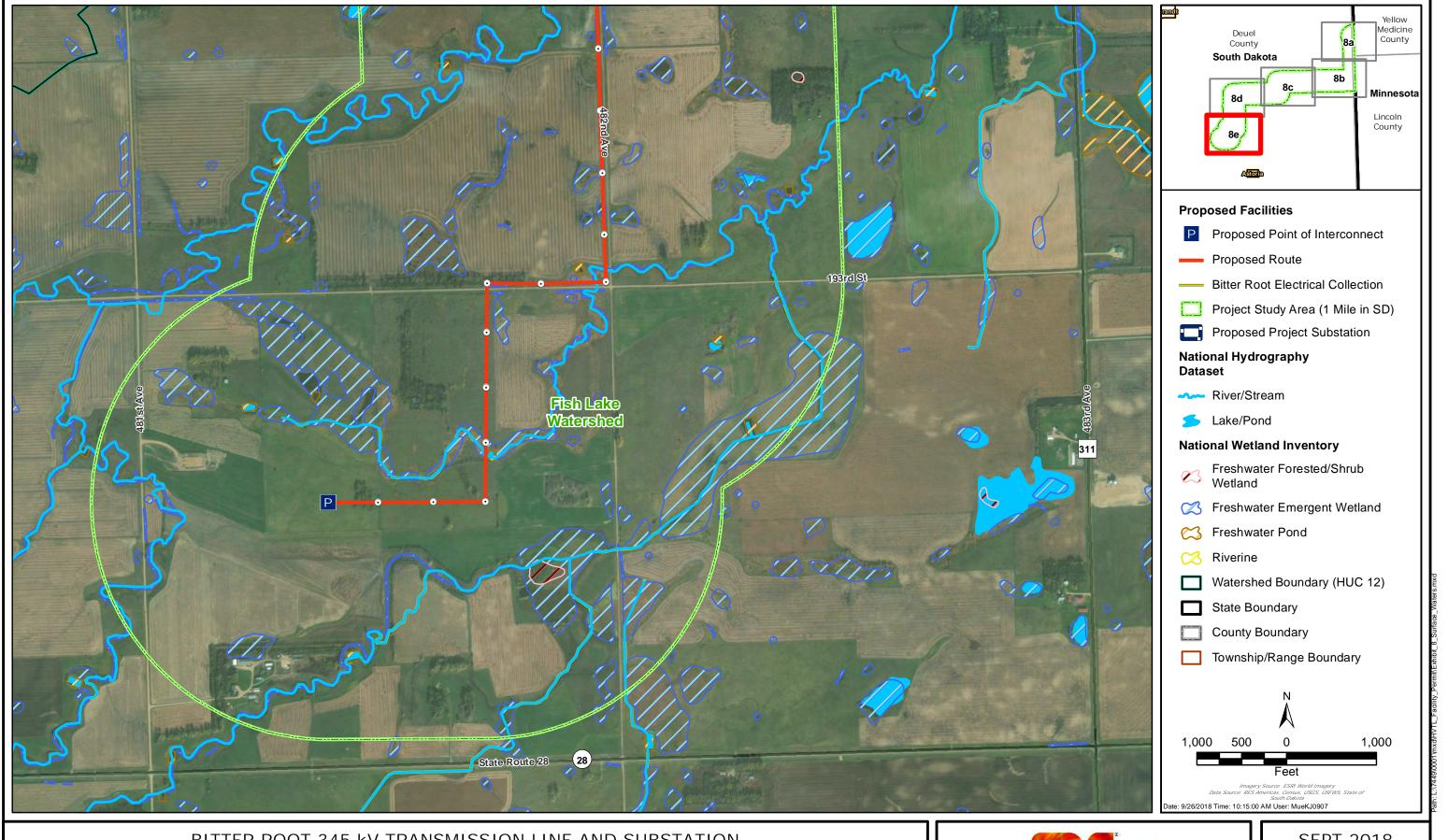


Exhibit 8d



BITTER ROOT 345 kV TRANSMISSION LINE AND SUBSTATION

Detailed Map of Surface Waters and Wetlands



**SEPT 2018** 

Exhibit 8e